ATTACHMENT TO AGENDA ITEM

Ordinary Meeting

21 October 2014

Agenda Item 9.7 Shared Storage Facility (Sports and Services Clubs) 13 Echuca Road, Mooroopna

Attachment 1	Site Plan	530
Attachment 2	Planning Property Report	531



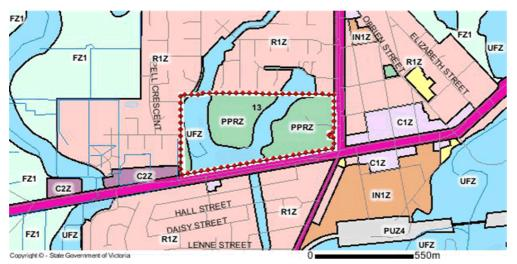
Planning Property Report

from www.dtpli.vic.gov.au/planning on 02 September 2014 11:07 AM


Address: 13 ECHUCA ROAD MOOROOPNA 3629 Crown Description: Allot. 6C PARISH OF MOOROOPNA Local Government (Council): GREATER SHEPPARTON Council Property Number: 175142 Directory Reference: VicRoads 672 F12

Planning Zones

PUBLIC PARK AND RECREATION ZONE (PPRZ) SCHEDULE TO THE PUBLIC PARK AND RECREATION ZONE URBAN FLOODWAY ZONE (UFZ) SCHEDULE TO THE URBAN FLOODWAY ZONE



Note: labels for zones may appear outside the actual zone - please compare the labels with the legend.



Copyright © - State Government of Victoria Disclaimer: This content is provided for information purposes only. No claim is made as to the accuracy or authenticity of the content. The Victorian Government does not accept any liability to any person for the Read the full disclaimer at <u>www.land.vic.gov.au/home/copyright-and-disclaimer</u>



Page 1 of 5

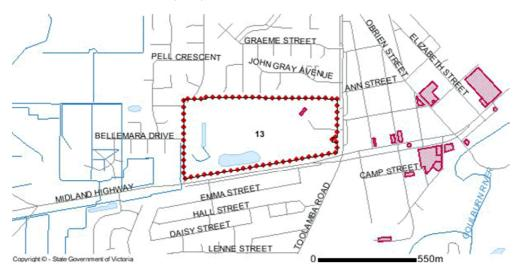
13-ECHUCA-ROAD-MOOROOPNA-PLANNING-PROPERTY-REPORT

Planning Overlays

FLOODWAY OVERLAY (FO) FLOODWAY OVERLAY SCHEDULE (FO)



HERITAGE OVERLAY (HO) HERITAGE OVERLAY SCHEDULE (HO51)



13-ECHUCA-ROAD-MOOROOPNA-PLANNING-PROPERTY-REPORT

Copyright © - State Government of Victoria Disclaimer: This content is provided for information purposes only. No claim is made as to the accuracy or authenticity of the content. The Victorian Government does not accept any liability to any person for the Read the full disclaimer at <u>www.land.vic.gov.au/home/copyright-and-disclaimer</u>



Page 2 of 5

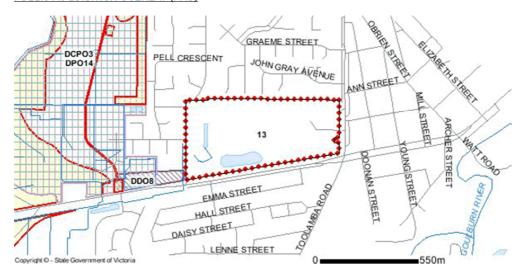
Planning Overlays

LAND SUBJECT TO INUNDATION OVERLAY (LSIO) LAND SUBJECT TO INUNDATION OVERLAY SCHEDULE (LSIO)



OTHER OVERLAYS

Other overlays in the vicinity not directly affecting this land DEVELOPMENT CONTRIBUTIONS PLAN OVERLAY (DCPO) DESIGN AND DEVELOPMENT OVERLAY (DDO) DEVELOPMENT PLAN OVERLAY (DPO) PUBLIC ACQUISITION OVERLAY (PAO)



Copyright © - State Government of Victoria Disclaimer: This content is provided for information purposes only. No claim is made as to the accuracy or authenticity of the content. The Victorian Government does not accept any liability to any person for the Read the full disclaimer at <u>www.land.vic.gov.au/home/copyright-and-disclaimer</u>



Page 3 of 5

13-ECHUCA-ROAD-MOOROOPNA-PLANNING-PROPERTY-REPORT

Planning Overlays Legend



Note: due to overlaps some colours on the maps may not match those in the legend.

Areas of Aboriginal Cultural Heritage Sensitivity

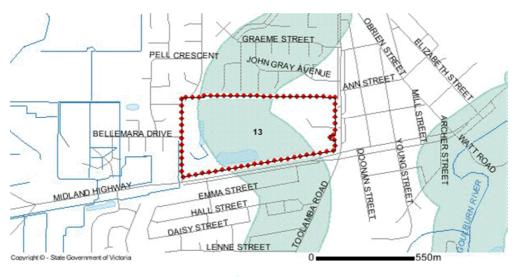
This property is within, or is affected by, one or more areas of cultural heritage sensitivity as described in the Aboriginal Heritage Regulations 2007.

The data provides indicative information about the location and extent of areas of Aboriginal cultural heritage sensitivity and is provided to assist with the decisions about the potential need to prepare a Cultural Heritage Management Plan in relation to proposed activities on this property.

For further information about whether a Cultural Heritage Management Plan is required go to Aboriginal Heritage Planning Tool

To find out if your property has any recorded Aboriginal cultural heritage places, such as scarred trees, occupation sites or places of burial, you can request information from the Victorian Aboriginal Heritage Register.

Find out more about the Victorian Aboriginal Heritage Register



Aboriginal Cultural Heritage Sensitivity 🗾 Aboriginal Cultural Heritage Sensitivity 🋄 Selected Land

13-ECHUCA-ROAD-MOOROOPNA-PLANNING-PROPERTY-REPORT

Copyright © - State Government of Victoria Disclaimer: This content is provided for information purposes only. No claim is made as to the accuracy or authenticity of the content. The Victorian Government does not accept any liability to any person for the Read the full disclaimer at <u>www.land.vic.gov.au/home/copyright-and-disclaimer</u>



Page 4 of 5

Further Planning Information

Planning scheme data last updated on 28 August 2014.

A **planning scheme** sets out policies and requirements for the use, development and protection of land. This report provides information about the zone and overlay provisions that apply to the selected land. Information about the State, local, particular and general provisions of the local planning scheme that may affect the use of this land can be obtained by contacting the local council or by visiting <u>Planning Schemes Online</u>

This report is NOT a **Planning Certificate** issued pursuant to Section 199 of the Planning & Environment Act 1987. It does not include information about exhibited planning scheme amendments, or zonings that may abut the land. To obtain a Planning Certificate go to <u>Titles and Property Certificates</u>

For details of surrounding properties, use this service to get the Reports for properties of interest

To view planning zones, overlay and heritage information in an interactive format visit Planning Maps Online

For other information about planning in Victoria visit www.dpcd.vic.gov.au/planning

Copyright © - State Government of Victoria Disclaimer: This content is provided for information purposes only. No claim is made as to the accuracy or authenticity of the content. The Victorian Government does not accept any liability to any person for the information provided. Read the full disclaimer at <u>www.land.vic.gov.au/home/copyright-and-disclaimer</u>



Page 5 of 5

13-ECHUCA-ROAD-MOOROOPNA-PLANNING-PROPERTY-REPORT