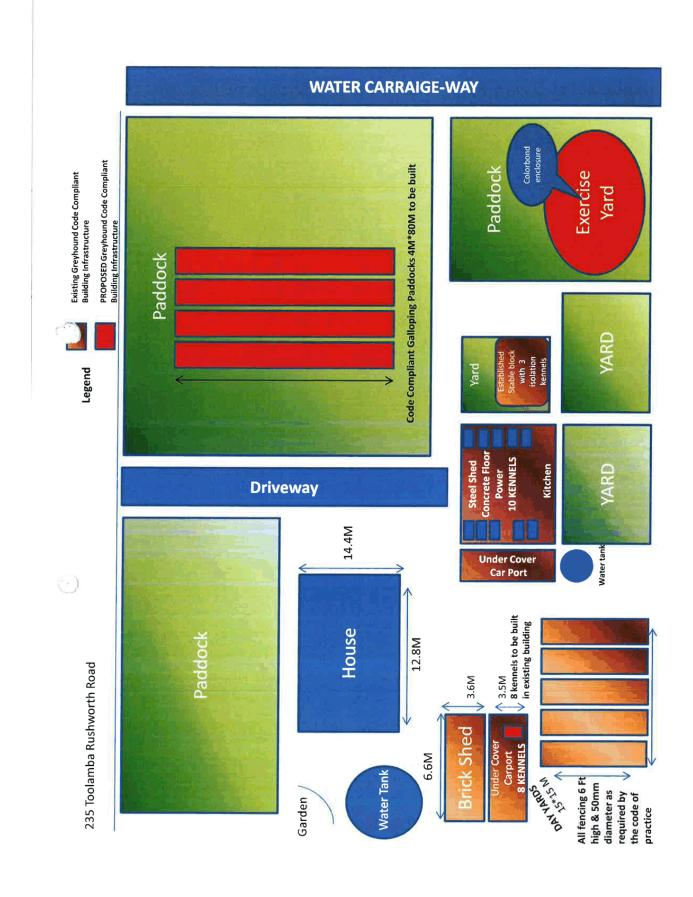
ATTACHMENT TO AGENDA ITEM

Ordinary Meeting

16 December 2014

Agenda Item 8.4	Use of land for Greyhound keeping (235 Too Rushworth Road, Toolamba)	lamba-
Attachment 1	Site Plan	306
Attachment 2	Planning Property Report	307
Attachment 3	Copy of Title	311

Attachment 1 Site Plan



Department of Transport, Planning and Local Infrastructure

Planning Property Report

from www.dtpli.vic.gov.au/planning on 30 September 2014 03:11 PM

Address: 235 TOOLAMBA-RUSHWORTH ROAD TOOLAMBA 3614

Lot and Plan Number: Lot 2 PS547712

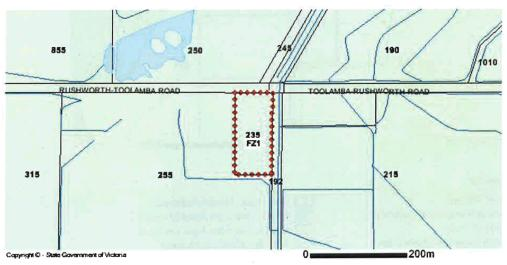
Local Government (Council): GREATER SHEPPARTON Council Property Number: 173461

Directory Reference: VicRoads 32 F9

Planning Zone

FARMING ZONE - SCHEDULE 1 (FZ1)

SCHEDULE TO THE FARMING ZONE - SCHEDULE 1



Note: labels for zones may appear outside the actual zone - please compare the labels with the legend.

Zones Legend		
ACZ - Activity Centre	IN1Z - Industrial 1	R1Z - General Residential
B1Z - Commercial 1	IN2Z - Industrial 2	R2Z - General Residential
B2Z - Commercial 1	IN3Z - Industrial 3	R3Z - General Residential
B3Z - Commercial 2	LDRZ - Low Density Residential	RAZ - Rural Activity
B4Z - Commercial 2	MUZ - Mixed Use	RCZ - Rural Conservation
B5Z - Commercial 1	NRZ - Neighbourhood Residential	RDZ1 - Road - Category 1
C1Z - Commercial 1	PCRZ - Public Conservation & Resource	RDZ2 - Road - Category 2
C2Z - Commercial 2	PDZ - Priority Development	RGZ - Residential Growth
CA - Commonwealth Land	PPRZ - Public Park & Recreation	RLZ - Rural Living
CCZ - Capital City	PUZ1 - Public Use - Service & Utility	RUZ - Rural
CDZ - Comprehensive Development	PUZ2 - Public Use - Education	SUZ - Special Use
DZ - Dockland	PUZ3 - Public Use - Health Community	TZ - Township
ERZ - Environmental Rural	PUZ4 - Public Use - Transport	UFZ - Urban Floodway
FZ - Farming	PUZ5 - Public Use - Cemetery/Crematorium	UGZ - Urban Growth
GRZ - General Residential	PUZ6 - Public Use - Local Government	
GWAZ - Green Wedge A	PUZ7 - Public Use - Other Public Use	 Urban Growth Boundary
GWZ - Green Wedge		

Copyright © - State Government of Victoria

Disclaimer: This content is provided for information purposes only. No claim is made as to the accuracy or authenticity of the content. The Victorian Government does not accept any liability to any person for the information provided.

Read the full disclaimer at www.land.vic.gov.au/home/copyright-and-disclaimer

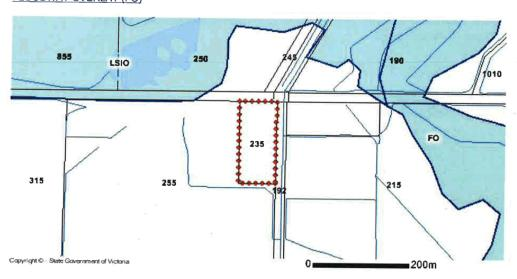
235-TOOLAMBA-RUSHWORTH-ROAD-TOOLAMBA-PLANNING-PROPERTY-REPORT



Department of Transport, Planning and Local Infrastructure

Planning Overlay

None affecting this land - there are overlays in the vicinity FLOODWAY OVERLAY (FO)



Overlays Legend AEO - Airport Environs LSIO - Land Subject to Inundation BMO - Bushfire Management (also WMO) MAEO1 - Melbourne Airport Environs 1 CLPO - City Link Project MAE02 - Melbourne Airport Environs 2 DCPO - Development Contributions Plan NCO - Neighbourhood Character DD0 - Design & Development PO-Parking DDOPT - Design & Development Part PAO - Public Acquisition DPO - Development Plan R0 - Restructure EAO - Environmental Audit RCO - Road Closure EMO - Erosion Management SBO - Special Building ESO - Environmental Significance SLO - Significant Landscape FO - Floodway SMO - Salinity Management HO - Heritage SRO - State Resource IPO - Incorporated Plan VPO - Vegetation Protection

Note: due to overlaps some colours on the maps may not match those in the legend.

Copyright © - State Government of Victoria

Disclaimer: This content is provided for information purposes only. No claim is made as to the accuracy or authenticity of the content. The Victorian Government does not accept any liability to any person for the information provided.

Read the full disclaimer at www.land.vic.gov.au/home/copyright-and-disclaimer

235-TOOLAMBA-RUSHWORTH-ROAD-TOOLAMBA-PLANNING-PROPERTY-REPORT



Page 2 of 3

Department of Transport, Planning and Local Infrastructure

Further Planning Information

Planning scheme data last updated on 25 September 2014.

A planning scheme sets out policies and requirements for the use, development and protection of land. This report provides information about the zone and overlay provisions that apply to the selected land. Information about the State, local, particular and general provisions of the local planning scheme that may affect the use of this land can be obtained by contacting the local council or by visiting Planning Schemes Online

This report is NOT a Planning Certificate issued pursuant to Section 199 of the Planning & Environment Act 1987. It does not include information about exhibited planning scheme amendments, or zonings that may abut the land. To obtain a Planning Certificate go to <u>Titles and Property Certificates</u>

For details of surrounding properties, use this service to get the Reports for properties of interest

To view planning zones, overlay and heritage information in an interactive format visit Planning Maps Online

For other information about planning in Victoria visit www.dpcd.vic.gov.au/planning

Copyright © - State Government of Victoria

Disclaimer: This content is provided for information purposes only. No claim is made as to the accuracy or authenticity of the content. The Victorian Government does not accept any liability to any person for the information provided.

Read the full disclaimer at www.land.vic.gov.au/home/copyright-and-disclaimer

235-TOOLAMBA-RUSHWORTH-ROAD-TOOLAMBA-PLANNING-PROPERTY-REPORT



Page 3 of 3

Attachment 3

Register Search Statement - Volume 11175 Folio 629

Copyright State of Victoria. This publication is copyright. No part may be reproduced by any process except in accordance with the provisions of the Copyright Act and for the purposes of Section 32 of the Sale of Land Act 1962 or pursuant to a written agreement. The information is only valid at the time and in the form obtained from the LANDATA REGD TM System. The State of Victoria accepts no responsibility for any subsequent release, publication or reproduction of the information.

REGISTER SEARCH STATEMENT (Title Search) Transfer of Land Act 1958

Security no : 124052364324K Produced 30/09/2014 12:02 pm 124052364324K

VOLUME 11175 FOLIO 629

LAND DESCRIPTION

Lot 2 on Plan of Subdivision 547712M.

PARENT TITLES :

Volume 09386 Folio 500 Volume 09498 Folio 541

Created by instrument AG855350D 06/11/2009

REGISTERED PROPRIETOR

Estate Fee Simple

Sole Proprietor

GEORGIA KATE WHITING of 235 TOOLAMBA-RUSHWORTH ROAD TOOLAMBA VIC 3614

AK938968L 03/03/2014

ENCUMBRANCES, CAVEATS AND NOTICES

MORTGAGE AL046809W 29/04/2014

PERPETUAL LTD

Any encumbrances created by Section 98 Transfer of Land Act 1958 or Section 24 Subdivision Act 1988 and any other encumbrances shown or entered on the plan set out under DIAGRAM LOCATION below.

DIAGRAM LOCATION

SEE PS547712M FOR FURTHER DETAILS AND BOUNDARIES

ACTIVITY IN THE LAST 125 DAYS

NIL

-----END OF REGISTER SEARCH STATEMENT-------

Additional information: (not part of the Register Search Statement)

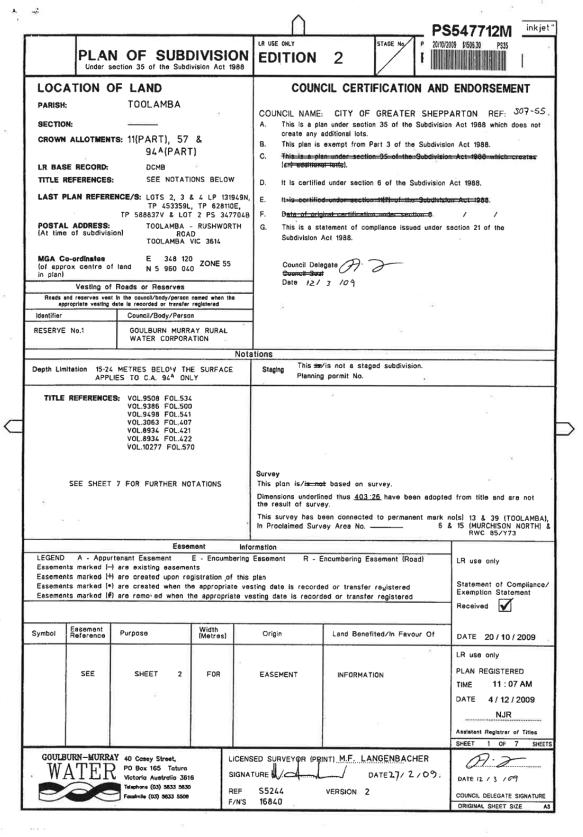
Street Address: 235 TOOLAMBA-RUSHWORTH ROAD TOOLAMBA VIC 3614

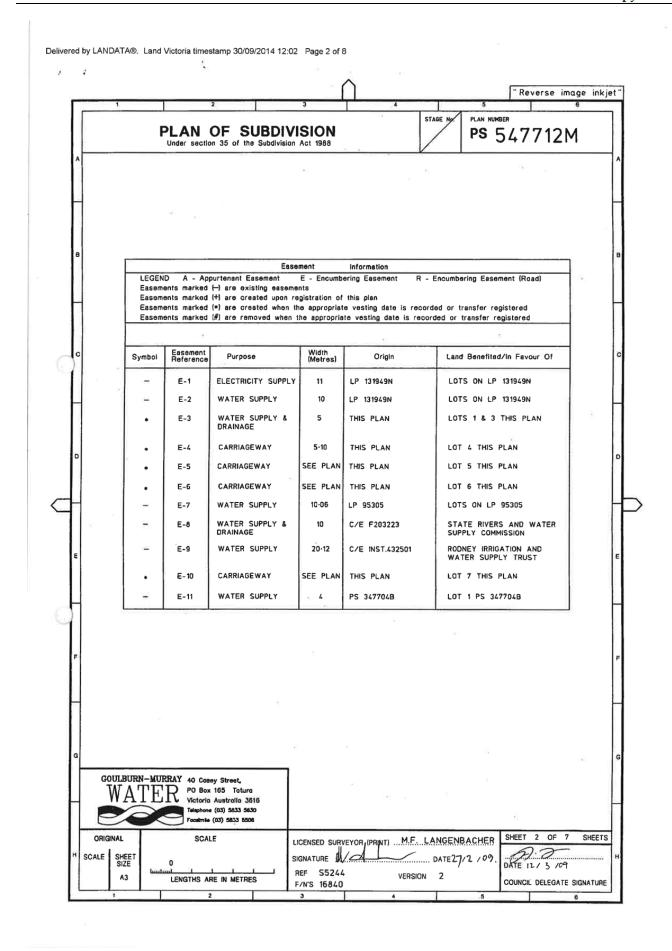
DOCUMENT END

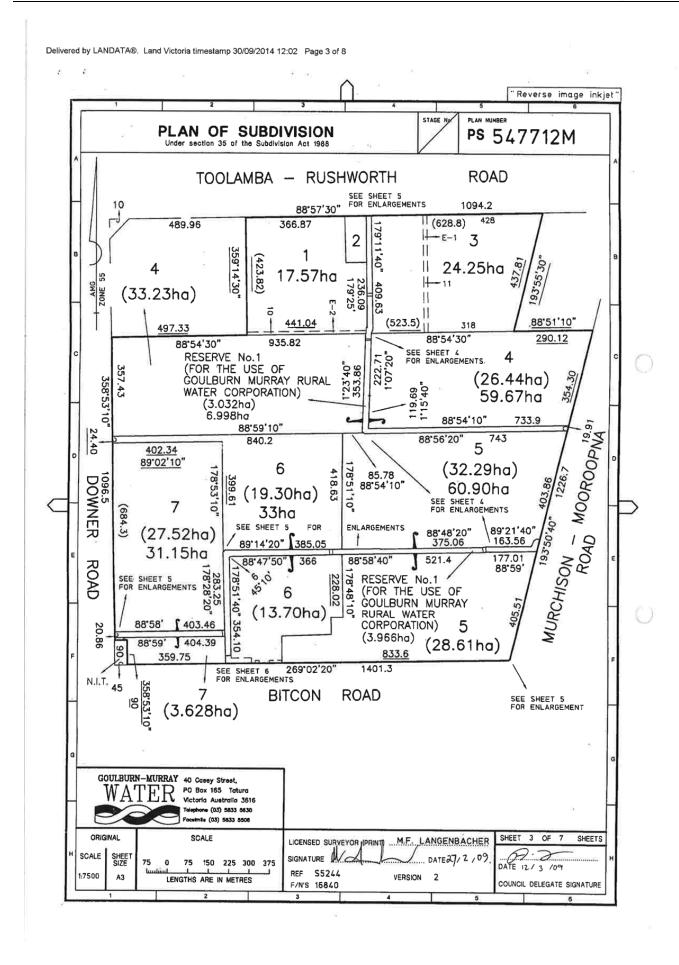
Delivered from the Landata ® System by SAI Global Property Division Pty Ltd Delivered at 30/09/2014, for Order Number 24167459. Your reference: 235 Toolamba-Rushworth Road - TM Plannin.

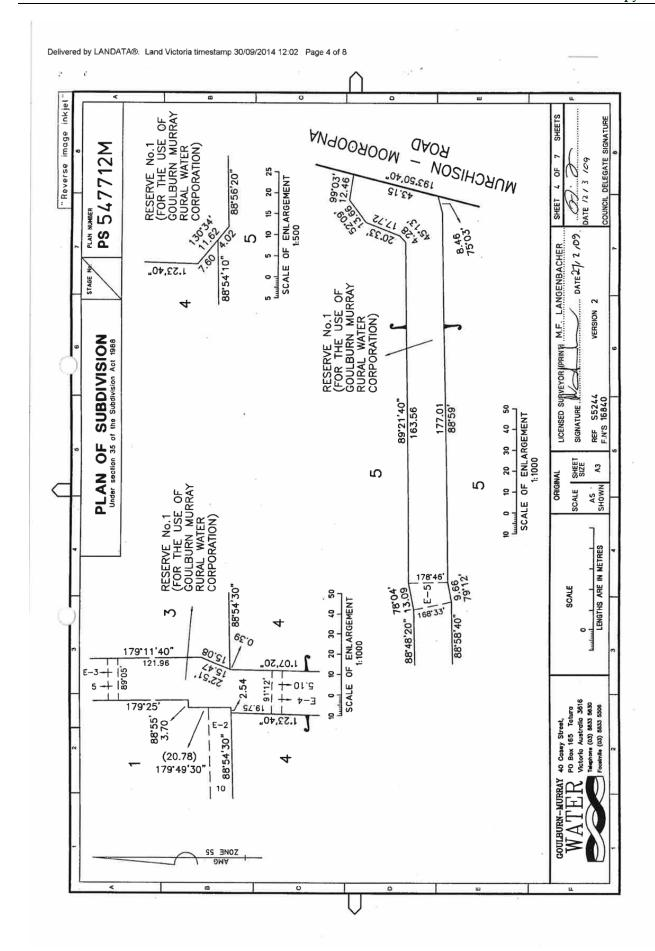
Delivered by LANDATA®. Land Victoria timestamp 30/09/2014 12:02 Page 1 of 8

© State of Victoria. This publication is copyright. No part may be reproduced by any process except in accordance with the provisions of the Copyright Act and for the purposes of Section 32 of the Sale of Land Act 1962 or pursuant to a written agreement. The information is only valid at the time and in the form obtained from the LANDATA® System. The State of Victoria accepts no responsibility for any subsequent release, publication or reproduction of the information.

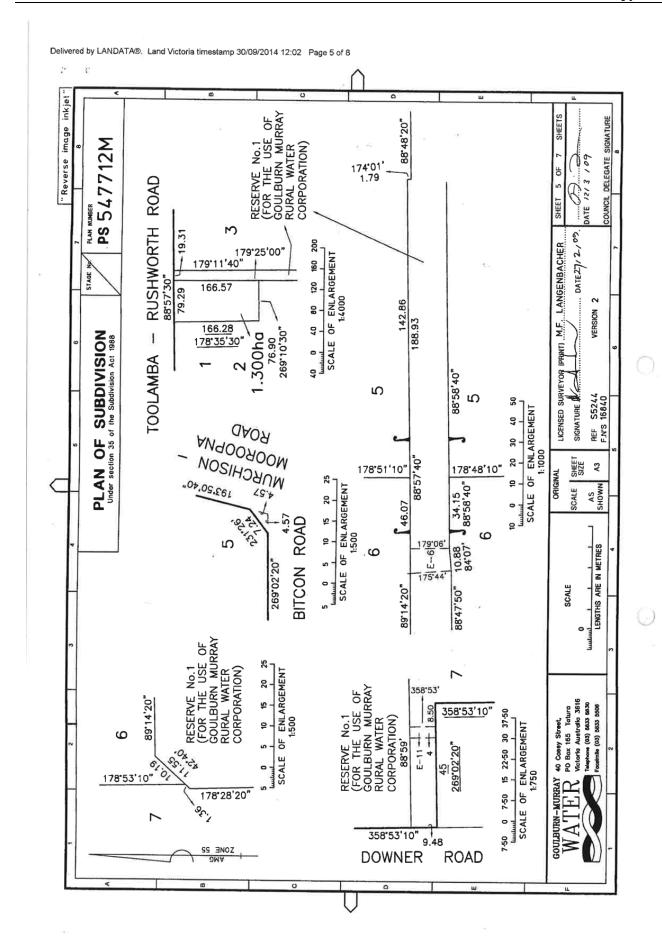




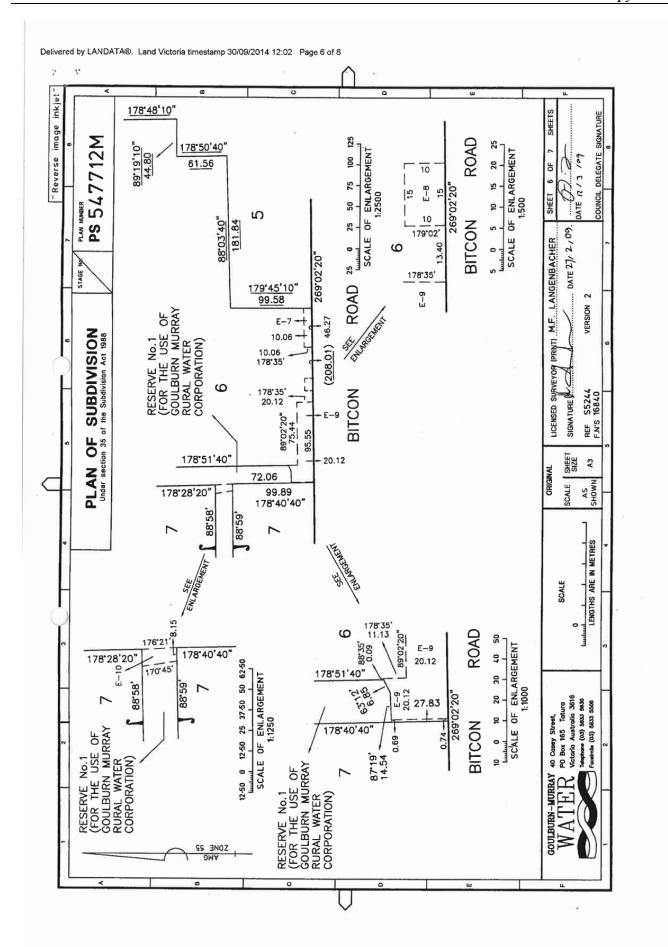


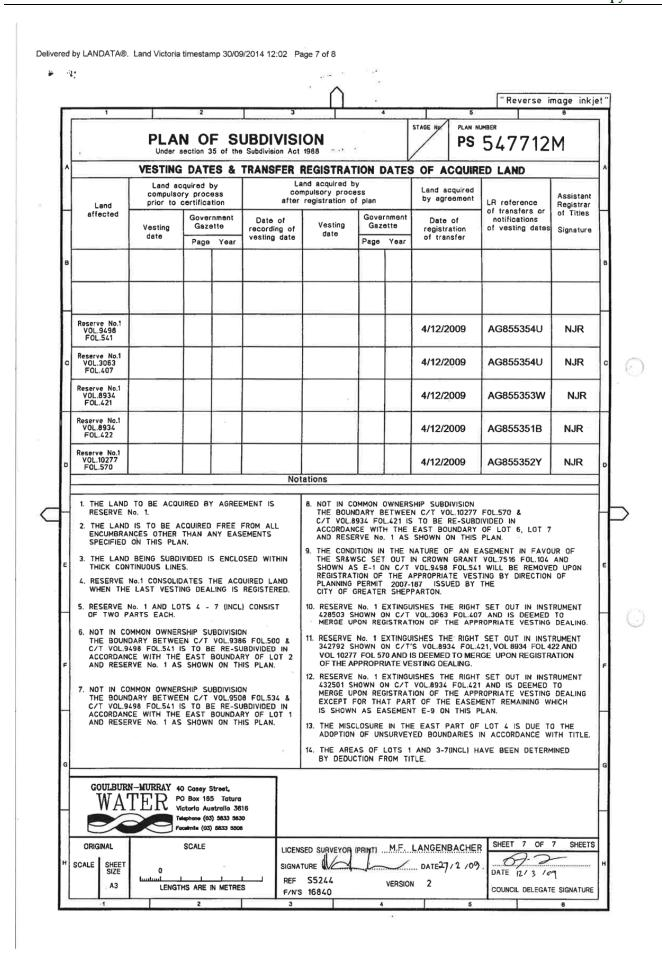


Attachment 3 Copy of Title



Attachment 3 Copy of Title





Delivered by LANDATA®. Land Victoria timestamp 30/09/2014 12:02 Page 8 of 8

MODIFICATION TABLE

RECORD OF ALL ADDITIONS OR CHANGES TO THE PLAN

PLAN NUMBER PS547712M

WARNING: THE IMAGE OF THIS DOCUMENT OF THE REGISTER HAS BEEN DIGITALLY AMENDED.
NO FURTHER AMENDMENTS ARE TO BE MADE TO THE ORIGINAL DOCUMENT OF THE REGISTER.

AFFECTED LAND/PARCEL	LAND/PARCEL IDENTIFIER CREATED	MODIFICATION	DEALING NUMBER	DATE	EDITION NUMBER	ASSISTANT REGISTRAR OF TITLES
Reserve 1		VESTING OF RESERVE	AG855354U	4/12/09	2	NJR
Reserve 1		VESETING OF RESERVE	AG855353W	4/12/09	2	NJR
Reserve 1		VESTING OF RESERVE	AG855351B	4/12/09	2	NJR
Reserve 1		VESTING OF RESERVE	AG855352Y	4/12/09	2	NJR
:						
				-		
			=			

Attachment 3 Copy of Title