## ATTACHMENT TO AGENDA ITEM

**Ordinary Meeting** 

19 September 2017

Agenda Item 9.4	The Shepparton-Melbourne Rail Corridor: A Guide to Proposed and Planned Infrastructure Projects, July 2017

Attachment 1	The Shepparton-Melbourne Rail Corridor: A Guide to Proposed and Planned Infrastructure Projects, July 2017	202
Attachment 2	Minutes Extract from Ordinary Council Meeting held or 18 April 2017	

## **Greater Shepparton City Council**

# THE SHEPPARTON – MELBOURNE RAIL CORRIDOR



## A Guide to Proposed and Planned Infrastructure Projects

July 2017

John Hearsch Consulting Pty Ltd

## The Shepparton – Melbourne Rail Corridor A Guide to Proposed and Planned Infrastructure Projects

#### Contents

1.		
2.	Infrastructure implementation sequencing	7
3.	Project outcomes	8
4.		9
	Inland Rail – lowering of rail track levels under overline structures Melbourne-Mangalore for	
	double stacking	
	New connection Albion to Truganina for access to proposed WIFT facility	
	New Western Interstate Freight Terminal (WIFT) facility at Truganina	
	Seymour – track and signalling alterations	
	Seymour-Shepparton – level crossings upgrading	13
	Mangalore-Shepparton - track upgrade Class 3 to Class 2	
	Seymour-Shepparton – Automatic Block Signalling to replace Train Orders safeworking system	
	Tabilk – new 1500m crossing loop	
	Shepparton – VLocity stabling and servicing facility	17
	Shepparton – expanded train crew facilities	
	Craigieburn to Seymour – provision of Automatic Block signalling	
	Interim Wallan turnback facility	
	Wallan and Donnybrook – station upgrading	
	Beveridge - new station	23
	Lockerbie – new station	
	Dysart-Seymour – duplication of Goulburn River bridge	
	Essendon – Buckley Street level crossing removal	
	Essendon – turnback facility	
	Glenroy – Glenroy Road level crossing removal	
	Melbourne Metro completion	
	Upfield line diversion comprising:	
	Signalling upgrading North Melbourne-Upfield for express services	
	Gowrie-Upfield duplication	
	Relocation of Upfield stabling facilities	
	Upfield-Roxburgh Park rehabilitation and duplication	
	Roxburgh Park –grade separated junction	
	Roxburgh Park – Craigieburn quadruplication	
	Craigieburn – additional platforms	
	Craigieburn – Wallan electrification	
	Southern Cross – Melbourne Airport railway	
	Melbourne Airport – Oaklands Junction link	
	Oaklands Junction – Wallan link (via OMR)	
	Wallan Interchange facility and train stabling	
	Wallan – Seymour track upgrade Class 2 to Class 1 using gauge convertible sleepers	
	Wallan – Seymour – Shepparton standard gauge conversion	
	Shepparton – Tocumwal and (if reopened) Shepparton-Dookie standard gauge conversion	
	Toolamba – Echuca – Deniliquin standard gauge conversion	42

 The Shepparton-Melbourne Rail Corridor - A Guide to Proposed and Planned Infrastructure Projects

 John Hearsch Consulting Pty Ltd - July 2017

Page 2

### The Shepparton – Melbourne Rail Corridor A Guide to Proposed and Planned Infrastructure Projects

#### 1. Overview

Prepared for the City of Greater Shepparton, this paper sets out details and a logical sequence for implementation of proposed and planned rail infrastructure projects that have relevance to the Melbourne-Shepparton rail corridor.

Shepparton is Victoria's fourth largest regional centre. However, its present rail services do not cater well for the area's increasing population – currently approximately 67,000 with over 90,000 in its catchment area extending to the NSW and beyond. Passenger demand is depressed due to the limited relevance of the timetables to customer needs, uncompetitive journey times and aging rolling stock. The rail service deficiencies are mainly a product of inadequate infrastructure which has received little significant investment over a very long period.

Melbourne to Seymour and Shepparton is the only regional rail corridor from Melbourne that was not part of the former Regional Fast Rail (RFR) project (2002-2006) and little has changed since. The more recent \$4 billion Regional Rail Link (RRL) project provided further significant enhancement to Geelong, Ballarat and Bendigo line services but had no bearing on North-Eastern or Goulburn Valley services. The Ballarat line received a further \$518 million allocation in the 2016/17 State Budget for major upgrading while the Gippsland line received \$435 million in the 2017/18 State Budget for the same purpose.

Shepparton and the Goulburn Valley region is significantly disadvantaged relative to the other major regional centres within a comparable distance from Melbourne. For example, Bendigo with a catchment area of similar size and distance from Melbourne, but with almost 50% greater population, currently has 22 weekday services each way to and from Melbourne. From January 2017, Shepparton has four. Significant improvement in service frequency will not be possible without appropriate infrastructure investment.

Shepparton trains are also much slower than those on the Bendigo line. The fastest Bendigo service takes 92 minutes at an average speed of 106 km/h. The fastest Shepparton service takes 145 minutes - an average speed of 75 km/h. Investment since 2002, both in new rolling stock and the Bendigo line infrastructure explains almost all of the difference. Shepparton trains are actually slower now than 20 years ago. They have used the same locomotives and carriages for more than the past 30 years.

Rail passenger services to Seymour and Shepparton are also significantly constrained by developments that will increasingly affect transit of these trains through the metropolitan area. In the absence of other actions, the coming operation of additional metropolitan services on the Craigieburn and Upfield lines and later, electrification to service the burgeoning Wallan, Beveridge and Donnybrook areas, will further impede Seymour and Shepparton services. The result will be that no satisfactory regional passenger service will be possible on this corridor when the infrastructure is shared with an intensively operated metropolitan service.

All of these issues can be resolved and passenger services to Seymour and Shepparton progressively enhanced through a well planned and sensibly implemented programme of short, medium and longer term infrastructure investments along the Melbourne-Seymour/Shepparton rail corridor, including the longer term diversion of these services to operate via Melbourne Airport. These

The Shepparton-Melbourne Rail Corridor – A Guide to Proposed and Planned Infrastructure Projects
John Hearsch Consulting Pty Ltd – July 2017 Page 3

investments must also be dovetailed with other planned projects on the relevant corridors within the metropolitan area.

There are also proposals for conversion of the corridor from broad gauge broad gauge (1600 mm or 5'3") network to standard gauge (1435 mm or 4'8½") in line with similar gauge standardisation works being implemented elsewhere on the Victorian rail network.

While the overall cost of a basic gauge conversion scheme for the Goulburn Valley and connecting lines is likely to be relatively modest at around \$100 million (including conversion of passenger rolling stock), the main benefits of such a project would accrue to freight, rather than to passenger traffic. In part, this is because standardisation would encourage multiple rail operators to enter the Victorian market, thus providing more aggressive competition with long distance road transport. The likely result is that increased volumes of rice, grain and other commodities would be transported by rail and other new opportunities would also emerge for rail freight.

A basic conversion scheme would not, of itself, involve any upgrading of the existing railway, but would simply reduce the distance between the rails by 165 mm, generally by using mechanised equipment to relocate one rail on the existing timber or gauge convertible concrete sleepers and track modifications on bridges and through level crossings. It would also require conversion to dual gauge of several tracks in Seymour and Echuca yards and associated signalling alterations.

If undertaken in the short term, standardisation of the Goulburn Valley lines as a standalone project would result in passenger and freight traffic being diverted from the broad gauge double line south of Seymour onto the single standard gauge line controlled by ARTC. This has significant downsides for efficient operation of Shepparton passenger services, and would raise many of the issues that have plagued V/Line Melbourne-Albury services since their conversion to standard gauge in 2011. That service has endured ongoing disruption and very poor reliability which has seriously damaged its reputation. This may also be partly attributable to the split responsibility between ARTC for infrastructure and V/Line for rolling stock and operations. There is ample anecdotal evidence to suggest that this has blurred accountability and led to ongoing blame shifting.

A more strategic and sustainable approach would be for gauge conversion of all broad gauge infrastructure north of Wallan to coincide with the proposed Melbourne Airport to Wallan link as detailed in this paper. It would also include conversion of the broad gauge lines between Wallan and Seymour and, once upgraded, enable Albury line passenger trains to again use the double track former broad gauge lines south of Seymour. Under this scenario, all north-eastern passenger trains would be diverted via the Melbourne Airport link, interchanging with metropolitan services at Wallan. Standard gauge freight trains would continue to use the ARTC corridor. This would produce an optimal outcome for both passenger and freight traffic.

This paper seeks to put some order, rationale and scope descriptions into the array of projects, some proposed in the March 2017 Passenger Services Improvements report to the Council<sup>1</sup>, and others being implemented or proposed in Government documents and plans, that will be required over the coming years to overcome the present infrastructure deficiencies. The projects include those on the direct Melbourne-Seymour/Shepparton corridor and connecting lines, those in the metropolitan area that interact with the corridor and other wider development projects that will also have a direct or indirect effect on the corridor.

<sup>&</sup>lt;sup>1</sup> "Shepparton Passenger Services Project – Passenger Improvements – 2017 Updated Report, GHD March 2017

The Shepparton-Melbourne Rail Corridor – A Guide to Proposed and Planned Infrastructure Projects
John Hearsch Consulting Pty Ltd – July 2017 Page 4

In this context, the paper deals with the following projects:

#### Seymour-Shepparton corridor and connecting lines – Passenger and Freight Projects

- Seymour track and signalling alterations
- Seymour-Shepparton level crossings upgrading
- Mangalore-Shepparton track upgrade Class 3 to Class 2
- Seymour-Shepparton Automatic Block signalling to replace Train Orders safeworking system
- Tabilk new 1500m crossing loop
- Shepparton VLocity stabling and servicing facility
- Shepparton expanded train crew facilities
- Seymour-Shepparton standard gauge conversion
- Shepparton Tocumwal and (if reopened)Shepparton-Dookie standard gauge conversion
- Toolamba Echuca Deniliquin standard gauge conversion

#### Melbourne-Seymour corridor (excluding metropolitan projects)

- Inland Rail –lowering of rail tracks beneath overline structures Melbourne-Mangalore for double stacking
- Craigieburn-Seymour provision of Automatic Block signalling
- Interim Wallan turnback facility
- Wallan and Donnybrook station upgrading
- Beveridge new station
- Lockerbie new station
- Dysart-Seymour duplication of Goulburn River bridge
- Wallan Seymour track upgrade Class 2 to Class 1 using gauge convertible sleepers
- Wallan-Seymour standard gauge conversion

#### Metropolitan area projects (relevant to the Seymour/Shepparton corridor)

- Essendon Buckley Street level crossing removal
- Essendon turnback facility
- Glenroy Glenroy Road level crossing removal
- Melbourne Metro completion
- Upfield diversion comprising:
  - Gowrie-Upfield duplication
  - Upfield-Roxburgh Park rehabilitation, duplication, electrification
  - Roxburgh Park –grade separated junction
  - o Roxburgh Park Craigieburn quadruplication
  - Craigieburn additional platforms
  - Craigieburn Wallan electrification
- Wallan Interchange facility and metro train stabling

#### Wider network development projects

- Inland Rail new connection Albion to Truganina for access to proposed WIFT facility
- New Western Interstate Freight Terminal (WIFT) facility at Truganina
- Southern Cross Melbourne Airport railway
- Airport Oaklands Junction link
- Oaklands Junction Wallan link (via OMR)

Section 2 of the paper provides an overview of the most likely sequencing of these projects assuming they are progressively funded and approved for implementation.

The Shepparton-Melbourne Rail Corridor - A Guide to Proposed and Planned Infrastructure Projects
John Hearsch Consulting Pty Ltd - July 2017 Psi America Provide America Provi

Page 5

Section 3 of the paper provides a generalised appreciation of the project outcomes, particularly as to the benefits which are expected to accrue to Shepparton, the wider Goulburn Region and Victoria as a whole.

Section 4 is a detailed listing, project by project, showing in each case:

- Project high level description and scope
- Potential timing
- Likely cost
- Potential funding source
- Project precursors (where applicable)
- Purpose and benefits
- Timing implications
- Network and operational implications
- Explanatory notes

### 2. Infrastructure implementation sequencing

Below is an indicative project sequencing programme covering the following periods:

Timelines	Projects
2017	
	Essendon – Buckley Street level crossing removal
	<ul> <li>Glenroy – Glenroy Road level crossing removal</li> </ul>
	<ul> <li>Craigieburn to Seymour – provision of Automatic Block signalling</li> </ul>
	<ul> <li>Wallan and Donnybrook – station upgrading</li> </ul>
	Interim Wallan turnback facility
	<ul> <li>Seymour – track and signalling alterations</li> </ul>
	<ul> <li>Seymour - Shepparton –upgrading of 32 level crossings</li> </ul>
	<ul> <li>Mangalore - Shepparton – track upgrade Class 3 to Class 2</li> </ul>
	<ul> <li>Seymour - Shepparton – Automatic Block Signalling to replace Train Orders</li> </ul>
	safeworking system
	<ul> <li>Tabilk – new 1500m crossing loop</li> </ul>
2021	
2021	
	Shepparton – VLocity stabling and servicing facility
	Shepparton – expanded train crew facilities
	<ul> <li>Inland Rail – lowering of rail track levels under overline structures Melbourne-</li> </ul>
	Mangalore for double stacking
	New connection Albion to Truganina for access to proposed WIFT facility
	New Western Interstate Freight Terminal (WIFT) facility at Truganina
	Lockerbie – new station
	Beveridge – new station
	<ul> <li>Essendon – turnback facility</li> </ul>
	Melbourne Metro completion
	Upfield line diversion comprising:
	Signalling upgrading North Melbourne-Upfield for express services
	<ul> <li>Gowrie-Upfield duplication</li> <li>Relocation of Upfield stabling facilities</li> </ul>
-	Upfield-Roxburgh Park rehabilitation and duplication
	Roxburgh Park –grade separated junction
	Roxburgh Park – Craigieburn quadruplication
2026	Craigieburn – additional platforms
2026	
	Craigieburn – Wallan electrification
	Wallan Interchange facility and metro train stabling
	Southern Cross – Melbourne Airport railway
	Wallan – Seymour track upgrade to Class 1 using gauge convertible sleepers     Depart - Seymour - duration of Coulture Diverse bridge
	Dysart - Seymour – duplication of Goulburn River bridge
	Wallan – Seymour – Shepparton gauge conversion     Shepparton – Tocumul and (if reasoned) Dockie gauge conversion
	Shepparton – Tocumwal and (if reopened) Dookie gauge conversion     Toolamba Echuca Dapiliquia gauge conversion
2021	Toolamba – Echuca – Deniliquin gauge conversion
2031	
2031	Malhaurna Airport - Osklanda lungtion link
	Melbourne Airport – Oaklands Junction link     Oaklands Junction = Wallan link (via OMP)
2036	<ul> <li>Oaklands Junction – Wallan link (via OMR)</li> </ul>
2050	
The Shopparton-	Melbourne Rail Corridor - A Guide to Proposed and Planned Infrastructure Projects

The Shepparton-Melbourne Rail Corridor - A Guide to Proposed and Planned Infrastructure Projects
 John Hearsch Consulting Pty Ltd - July 2017
 Page 7

#### 3. Project outcomes

The projects listed above are important enablers for a range of significantly improved passenger and freight services, many of which will be of direct benefit to Shepparton and the wider Goulburn Region. The potential outcomes are listed below in timelines corresponding to those in Section 2.

#### By 2021:

- Loco-hauled passenger trains replaced with VLocity railcars operating up to 8 return trips on weekdays and 7 on weekends with average trip times of 2 hours, 20 minutes via Broadmeadows for services running express between Seymour and Broadmeadows. Regional/metro interchange retained at Broadmeadows.
- Additional freight services operate between Melbourne and Tocumwal, making use of the crossing loop at Tabilk.

#### Between 2021 and 2026:

• VLocity railcars operating 9 return trips on weekdays and 8 on weekends with average trip times of 2 hours 15 minutes via Upfield for services running express between Seymour and Craigieburn. Regional/metro interchange relocated to Craigieburn.

#### Between 2026 and 2031:

 VLocity railcars operating 9 return trips on weekdays and 8 on weekends with average trip times of 2 hours 15 minutes via Upfield for services running express between Seymour and Craigieburn. Slower trip times through the metropolitan area following electrification to Wallan are offset by faster running between Wallan and Seymour following track upgrading. Regional/metro interchange relocated to Wallan.

#### Between 2031 and 2036:

- New bi-modal trains introduced in preparation for services to be diverted via Melbourne Airport.
- New bi-modal trains replace VLocity railcars and operating 10 return trips every day with average trip times of 1 hour 55 minutes to Southern Cross via Melbourne Airport (1 hour 40 minutes to the Airport). From Seymour, services stop at Wallan, Melbourne Airport and Sunshine only. Regional/metro interchange at Wallan and Sunshine.

#### Possibilities beyond 2036:

- High Speed Trains operating Melbourne to Sydney and Canberra via Melbourne Airport, Shepparton and Albury/Wodonga.
- Reopening of passenger services Melbourne to Echuca via Toolamba and Kyabram.
- Reopening of freight line Tocumwal to Narrandera enabling diversion of Griffith area freight trains via Shepparton and providing an alternative inland rail corridor Melbourne to Brisbane via Shepparton.
- Rail freight bypass line added to Goulburn Valley Highway bypass with connection to major GV Link intermodal freight terminal and freight precinct.

### 4. Detailed project listings

Project high level	Inland Rail – lowering of rail track levels under overline structures Melbourne-		
description and	Mangalore for double stacking		
scope	As an integral part of the Melbourne-Brisbane Inland Rail project, the existing ARTC		
	standard gauge line has to be lowered beneath overline bridges at approximately 18		
	locations between Albion and Mangalore to provide 7.1m clearance above rail level so		
	as to enable double stacking of containers on rail wagons.		
Potential timing	Complete by 2024		
Likely cost	Approximately \$250 million		
Potential funding	Commonwealth Government equity contribution to ARTC		
source			
Project precursors	None		
(where applicable)			
Purpose and	To enable double stacking of containers between Melbourne and Brisbane and between		
benefits	Melbourne and Perth (both via Parkes). Benefits are reduced unit costs for line haul of		
	containers through improved asset utilisation.		
Timing	Intention is to complete by 2024 so that double stacking of containers can occur		
implications	between Melbourne and Brisbane via Inland Rail from day one of operations. For this to		
	occur, the WIFT facility project also needs to be completed as double stacking is not		
	possible via the existing corridor into the Melbourne Dynon area freight terminals,		
	principally due to the tight dimensions of the Bunbury Street tunnel under Footscray.		
Network and	The major implication of this project is an anticipated major uplift in the rail market		
operational	share of freight (possible 300% increase over 5 years) between Melbourne and Brisbane.		
implications	In addition, to take advantage of its potential double stacking capability, some		
	Melbourne-Perth services which now operate via Adelaide, are likely to be diverted to		
	instead operate via Parkes and Broken Hill. These factors could produce an up to four-		
	fold increase in train numbers operating on the ARTC corridor between Melbourne and		
	Albury. In turn, this will drive the need for early consideration of completing duplication		
	of the standard gauge line between Jacana and Seymour.		
Explanatory notes	Provision of double stacking clearance has to occur over the entire route of the		
	proposed Melbourne-Brisbane Inland Rail corridor before it can be utilised as such. In		
	addition, the proposed WIFT terminal facility and its connecting links to the ARTC		
	network would need to become operational as double stack trains cannot operate from		
	the present Melbourne end interstate rail terminals in the Dynon area. When		
	completed, these projects will also allow trains conveying double stacked containers to		
	operate between Melbourne and Perth, running via Albury, Parkes and Broken Hill		
	instead of via Adelaide.		



Double stack container train

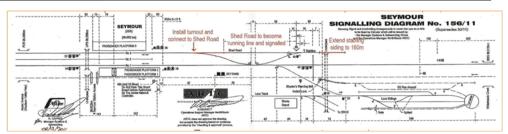
The Shepparton-Melbourne Rail Corridor - A Guide to Proposed and Planned Infrastructure Projects John Hearsch Consulting Pty Ltd – July 2017

Page 9

Project high level	New connection Albion to Truganina for access to proposed WIFT facility. The
description and	WIFT project at Truganina is complementary to, but not part of the Melbourne-
scope	Brisbane Inland Rail Project. To connect to the proposed WIFT site, a new two-track
	rail corridor is to be established between a point north of Albion on the ARTC
	interstate line and Truganina, as shown on the attached maps
Potential timing	Complete by 2024
Likely cost	Approximately \$500 million
Potential funding	Anticipated Commonwealth Government equity contribution to ARTC
source	Anticipated commonwealth obvernment equity contribution to Ante
Project precursors	The proposed corridor has yet to be protected through Planning Scheme
(where applicable)	amendments and subsequent acquisition processes.
Purpose and	To provide access to the proposed Western Interstate Freight Terminal (WIFT) at
benefits	Truganina. Benefits are to enable introduction of double stacking of containers
	between Melbourne, Brisbane and Perth (via Parkes) and overall improved terminal
	capacity and efficiency for interstate and other rail freight services.
Timing	Intention is to complete by 2024 so that double stacking of containers can occur
implications	between Melbourne and Brisbane via Inland Rail from day one of operations. For
	this to occur, in addition to the new rail corridor between Albion and Truganina to
	provide a connection into the proposed WIFT facility, the modification of rail tracks
	beneath all overline structures also needs to be completed as double stacking is not
	possible via the existing corridor into the Melbourne Dynon area freight terminals,
	principally due to the tight dimensions of the Bunbury Street tunnel under
	Footscray.
	This project can be regarded as an interim solution as the longer term proposition is
	to connect the WIFT facility directly into the Outer Metropolitan Ring (OMR)
	corridor from its western boundary with rail connections both north-east towards
	Sydney and Brisbane and south-west towards Adelaide and Perth.
Network and	The proposed new corridor will interface with the existing ARTC interstate corridor
operational	approximately 1km north of Albion through an at-grade junction. This connection
implications	will be used for trains to and from Albury, Sydney and Brisbane. Trains proceeding
	to and from Adelaide and Perth will use a connecting link which interfaces with the
	existing ARTC interstate corridor near Albion station through a further at-grade
	junction (see accompanying map). Westbound trains would then travel via
	Tottenham Junction, Brooklyn and Newport before proceeding directly towards
	Geelong.
	Provision of double stacking clearance has to occur over the entire route of the
	proposed Melbourne-Brisbane Inland Rail corridor before it can be utilised as such.
	When completed, this will also allow trains conveying double stacked containers to
	operate between Melbourne and Perth, running via Albury, Parkes and Broken Hill
	instead of via Adelaide.
Explanatory notes	

Project high level	New Western Interstate Freight Terminal (WIFT) facility at Truganina. The
description and	purpose of this proposed major facility is to replace the existing interstate rail
scope	freight terminals at South Dynon and North Dynon. The terminal would be located
	on a 300ha site at Truganina bounded by Christies Road to the east, Boundary Road
	to the south, Middle Road to the north and Hopkins Road to the west.
Potential timing	Originally proposed for 2030 or later, could now come forward 5 years or more due
	to potential Melbourne-Brisbane Inland Railway completion by around 2024.
Likely cost	Approximately \$1 billion
Potential funding	Possible mix of Commonwealth, State and private sector sources
source	
Project precursors	The proposed property has yet to be protected through Planning Scheme
(where applicable)	amendments and subsequent acquisition processes.
	It cannot function as a rail terminal until the proposed new connection Albion to
	Truganina is in place. Inland Rail project completion or near completion is a key
	driver.
Purpose and	To replace existing congested freight terminals in the Dynon area and release some
benefits	existing railway land for redevelopment. Benefits are to enable introduction of
	double stacking of containers between Melbourne, Brisbane and Perth (via Parkes)
	and overall improved terminal capacity and efficiency for interstate and other rail
	freight services
Timing	Inland Rail project requires at least first stage of WIFT facility completion to permit
implications	double stacking of containers to/from Brisbane and Perth (via Parkes)
Network and	Once fully operational, WIFT should effectively release the existing South Dynon
operational	and North Dynon terminals for alternative use, noting that the South Dynon facility
implications	is leased to Pacific National until 2031. The North Dynon facility is managed by
	Qube Logistics under a short term arrangement with VicTrack and is principally used
	to service Aurizon trains heading to Perth and Brisbane. The expectation is that the
	North Dynon property will eventually be released to the Property Development
	market while South Dynon could be integrated with Port of Melbourne's
	operations. In turn, this should substantially diminish the number of long freight
	trains running between South Dynon Junction and Tottenham Junction and free up
	capacity in this corridor for port/rail shuttle trains and/or additional passenger train
	movements.
Explanatory notes	

Project high level description and	Seymour – track and signalling alterations. Involves provision of a new turnout		
scope	immediately north of No.3 platform at Seymour, connection to a former stabling		
scope	siding and its extension to 160 metres in length to accommodate a 6-car VLocity		
	train.		
Potential timing	As soon as practicable		
Likely cost	Approximately \$4 million.		
Potential funding	State or Commonwealth Government budget allocation		
source			
Project precursors	None		
(where applicable)			
Purpose and	To enable simultaneous arrivals and departures at Seymour of broad gauge		
benefits	services. Benefits are to facilitate operation of additional passenger and freight		
	services between Melbourne, Seymour and Shepparton by virtue of increasing		
	corridor capacity through more expeditious crossing of trains at Seymour.		
Timing	Needed to accommodate additional passenger or freight services operating		
implications	between Seymour and Shepparton.		
Network and	Seymour station and yard, as presently configured, cannot accept simultaneous		
operational	arrivals from both the Melbourne and Shepparton directions as there is no overrun		
implications	protection at the Down (northern) end of the station. To overcome this situation, it		
	is proposed to install a new turnout beyond the Down end of No.3 platform and		
	connect it to the Shed Road track, together with an extension of the Stabling Road		
	to a minimum of 160 metres in length in order to accommodate a 6-car VLocity		
	consist or equivalent (see diagrams below). Provision of the new stabling track will		
	eliminate the need for trains requiring short term daytime stabling to proceed		
	across the ARTC interstate corridor in order to access the Seymour Loco depot area.		
Explanatory notes			



Seymour station and yard (Down end) showing proposed alterations to permit simultaneous arrivals in each direction



Aerial photograph of Seymour station and yard (Down end) showing proposed alterations

Project high level description and scope	Seymour-Shepparton – level crossings upgrading. Involves upgrading of 32 level crossings between Seymour and Shepparton that do not meet current standards and minor adjustments to 12 existing RFR standard crossings beyond Mangalore to handle the increased speed of VLocity railcars.
Potential timing	As soon as practicable
Likely cost	\$19.5 million
Potential funding source	State Budget allocation
Project precursors (where applicable)	None
Purpose and benefits	To enable operation of VLocity railcars between Melbourne and Shepparton. Benefits are to increase safety for road users, rail passengers and train crew when traversing the respective level crossings.
Timing implications	Required prior to VLocity railcars being allowed to operate regular passenger services between Seymour and Shepparton.
Network and operational implications	The current level crossing situation between Seymour and Shepparton is summarised in the table below. All 32 level crossings currently equipped with flashing lights only and passive protection only will require upgrading to full RFR standards before VLocity trains can operate on the corridor. The eight occupation crossings will require individual assessment and may also require additional minor treatment such as new gates with special locks or frangible gates that are permanently locked but can be forced open if necessary, e.g. by emergency services vehicles. These improvements will provide safety benefits to all road users in the areas concerned and also be of general benefit for rail freight and passenger operations.
Explanatory notes	

Level crossings Seymour to Shepparton – current protection					
	RFR standard	Flashing	Passive only	Occupation	Total
Line section	(flashing lights	lights only	(Stop or Give	crossings (no	number
	and booms)		Way signs)	protection)	
Seymour-Mangalore	1		1		2
Mangalore-Nagambie	2	4	5	1	12
Nagambie-Murchison East	4		9	1	14
Murchison East-Toolamba	1	1	6	4	12
Toolamba-Mooroopna	1	1	5	2	9
Mooroopna-Shepparton	4				4
Totals	13	6	26	8	53

Project high level	Mangalore-Shepparton – track upgrade Class 3 to Class 2. This project involves			
description and	replacement of very old 45kg/m rail between Mangalore and Murchison East with			
scope	new 50kg/m rail, a minor program of sleeper replacement between Mangalore an			
scope	Shepparton and miscellaneous associated works.			
Potential timing	As soon as practicable			
Likely cost	In the range of \$22 to \$29 million			
Potential funding	State Budget allocation (routine maintenance elements could be partly funded from			
source	V/Line's asset management budget).			
Project precursors	None			
(where applicable)				
Purpose and	To enable 130km/h operation of VLocity railcars and 115 km/h operation of			
benefits	locomotive hauled passenger trains between Mangalore and Shepparton. Benefits			
	include faster trip times for passengers and improved train crew productivity and			
	asset utilisation.			
Timing	Operation of VLocity railcars between Seymour and Shepparton will be limited to			
Timing implications				
Implications	existing speeds of 95-100 km/h until the upgrade to Class 2 standard has been			
	undertaken.			
Network and	The Shepparton line is already at Class 2 standard between Seymour and Mangalore			
operational	(11 km). The remaining 72 km beyond Mangalore is likely to require some attention			
implications	for it to be upgraded from Class 3 to Class 2 standard, thus permitting VLocity DMUs			
	to operate at up to 130 km/h on suitably aligned track. Based on general			
	observation, the Mangalore to Shepparton section of track is in reasonable			
	condition with rail joints continuously welded and sleepers, ballast and drainage			
	also in average to good condition. Major bridge renewals and decking upgrading			
have recently been undertaken in the vicinity of Toolamba and Moor				
number of level crossings have also been reconditioned in recent time				
	been re-laid with concrete sleepers and a third rail making provision for future			
	gauge standardisation.			
	However, the rail between Mangalore and Murchison East (38 km) is very old 45			
	kg/m section that was cascaded from the main north-eastern line many years ago.			
	An allowance has been made for this to be replaced with new 50 kg/m rail,			
	including installation. Allowance has also been made for a minor tie cycle between			
	Mangalore and Shepparton (sleeper renewal at 200/km) and track re-surfacing. A			
	further allowance has been included for miscellaneous associated works such as			
	drainage improvement, replacement of turnout bearers, vegetation control,			
	localised rail grinding, etc.			
Explanatory notes	To the extent that future sleeper installation between Seymour and Shepparton			
	uses concrete instead of timber sleepers, these must be of the gauge convertible			
	type in anticipation that the Shepparton/Tocumwal and connecting lines will be			
	converted to standard gauge in the foreseeable future.			

Ducto at high lawel	Courseur Shannantan Automatic Black Siznalling to real as Train Orders
Project high level description and	Seymour-Shepparton – Automatic Block Signalling to replace Train Orders
scope	safeworking system. Involves installation of a new signalling system to control all
scope	train movements between Seymour and Shepparton, remotely controlled from
	Melbourne. This would replace the existing manual Train Orders safeworking
	system which currently requires a delay for Down trains at Seymour and is relatively
	inflexible. The proposed system would provide for a new crossing loop at Tabilk
	(see separate item), allow for follow-on movements and also remotely control
	access to sidings at Murchison East and Mooroopna and the Echuca line junction at
	Toolamba.
Potential timing	As soon as practicable
Likely cost	\$10 to 14 million, excluding a new crossing loop.
Potential funding	State Budget allocation
source	
Project precursors	Suitable communications infrastructure. (This will require further investigation at
(where applicable)	the concept design stage – likely to involve managed services provided via VicTrack
	and Telstra).
Purpose and	To improve track capacity by introducing closer headways (follow-on movements),
benefits	expediting train crosses and eliminating dwell time at Seymour for Shepparton
	services. Benefits include capacity to run additional services and improved overall
	operating flexibility and efficiency.
Timing	The existing Train Orders system will be unable to support more than a Shepparton
implications	five trains each way service frequency.
Network and	The new remotely controlled signalling system between Seymour and Shepparton
operational	would effectively divide the line into four block sections, i.e. Seymour to Tabilk
implications	Loop, Tabilk Loop to Murchison East, Murchison-East to Toolamba and Toolamba to
	Shepparton, thus enabling limited follow-on movements in each direction. Apart
	from the proposed new Tabilk crossing loop, the system would also remotely
	control entry to intermediate sidings at Murchison East and Mooroopna and control
	the junction to the Echuca line at Toolamba. It will also interface with existing
	signal installations at Seymour and Shepparton.
Explanatory notes	-Orie merene ac a stringer and another com

Project high level	Tabilk - new 1500m crossing loop. Involves construction of a new remotely
description and	controlled crossing loop near the site of the former station at Tabilk (between
scope	Mangalore and Nagambie), suitable for crossing opposing passenger trains with
	minimal delay and for accommodating freight trains up to 1200 metres in length.
Potential timing	As soon as practicable
Likely cost	\$14 to 19 million
Potential funding	State Budget allocation
source	
Project precursors	Suitable communications infrastructure. (This will require further investigation at
(where applicable)	the concept design stage – likely to involve managed services provided via VicTrack
	and Telstra).
Purpose and	To enable operation of additional passenger and freight services and enhanced
benefits	ability to recover from late running. Benefits include more expeditious train
	crossing, reduced turnaround time at Shepparton for passenger services and
	considerably reduced delays to freight services when interworked with more
	frequent passenger services. In turn, this will substantially improve train crew
	productivity and asset utilisation.
Timing	Should be constructed concurrently with installation of a new Automatic Block
implications	Signalling system between Seymour and Shepparton. While it could be operated
	under the existing Train Orders safeworking system, regular delays would be
	encountered when trains cross at or follow-on from that location.
Network and	While it was previously proposed that the existing crossing loop at Murchison East
operational	be upgraded for this purpose, simulation of a two hour interval passenger timetable
implications	suggests that this would result in excessive turnaround times at Shepparton.
	Instead, it is proposed that a new 1500m long crossing loop (1700m between main
	line turnouts) be constructed between MP 117.4 and 119.1 near the former Tabilk
	station site between Avenel Road (at MP 116.837) and Tabilk-Monea Road (at MP
	119.340) level crossings in the section between Mangalore and Nagambie. The site
	is on straight and near level track and would require minimal earthworks. When
	the new signalling is installed, on-time train crosses there would allow one service
	to pass through the loop at full speed while the opposing train could move slowly
	through the loop until the signals clear. The crossing loop would also have freight
	benefits in facilitating operation of freight trains up to 1200m in length by having
	clear standing room of 1200 metres plus 300 metres for signal overlap.
Explanatory notes	

Proto de la tale da cal	
Project high level description and	Shepparton – VLocity stabling and servicing facility. Involves provision of new
scope	overnight stabling and servicing facilities for VLocity railcars, proposed by re-
scope	purposing and upgrading the former oil company sidings at the Dookie line junction,
	2.5km north of Shepparton. Includes enhanced signalling between Shepparton and
	Dookie Junction.
Potential timing	To be completed prior to introduction of VLocity railcars on the Shepparton line.
Likely cost	\$9 to 12 million
Potential funding	State Budget allocation
source	
Project precursors	Seymour to Shepparton level crossings upgrading, track upgrading and signalling
(where applicable)	improvements sufficient to enable VLocity railcar operations
Purpose and	To provide required security and facilities for overnight servicing and stabling of
benefits	VLocity railcars at Shepparton. Benefits include more expeditious movement of
	trains between Shepparton station and stabling, improved security and more
	efficient servicing facilities. Benefits also accrue to local residents and the local
	economy through increased potential for commercial development in the
	Shepparton station precinct by virtue of locating train stabling and servicing
	functions in an industrial area some distance from residences.
Timing	Should form part of a packaged program for significant passenger service
implications	improvements on the Seymour-Shepparton corridor.
Network and	A security compound for stabling VLocity railcars and additional train crew facilities
operational	will also be needed at Shepparton. The existing Shepparton station yard is
implications	considered unsuitable for this purpose, partly because its use involves avoidable
	shunt manoeuvres, partly because the existing yard sidings are within 100 metres of
	the nearest residences where noise will likely be an issue and particularly because
	the property involved has potential for significant complementary commercial
	redevelopment. Therefore it should not be held for overnight train stabling if other
	acceptable alternatives exist.
	Accordingly, it is proposed that negotiations take place with the existing siding
	owner to adapt part of the former Shell oil sidings complex, some 2.5km north of
	Shepparton station, to provide stabling accommodation for up to 12 VLocity cars,
	together with the normal toilet servicing and water supply facilities required for
	overnight servicing of these vehicles (see diagram below). The facility would have
	two parallel sidings, each 180 metres in length. The estimated cost includes
	alterations to signalling between Shepparton station and the oil sidings, including
	provision for a remote controlled security gate, signalled entry and exit from the
	sidings, road access from Old Dookie Road and secure car parking for train crews.
Explanatory notes	

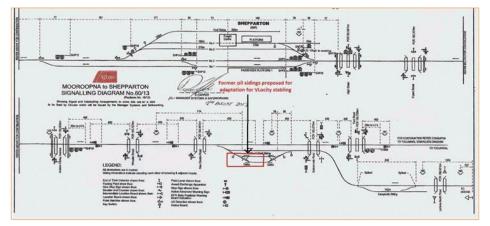
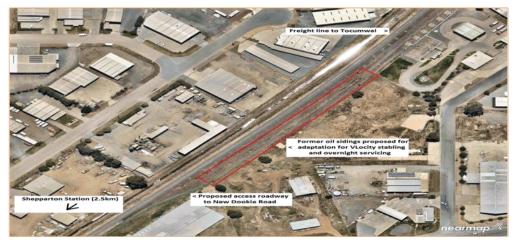


Diagram showing location of proposed VLocity stabling sidings 2.5km north of Shepparton station



Location of proposed VLocity stabling sidings north of Shepparton Station



Entrance to Oil Company sidings to be re-used for VLocity stabling - line to Tocumwal to the left, Dookie to the right

Project high level	Shepparton – expanded train crew facilities. Involves provision of new or
description and	expanded train crew facilities and amenities to support additional train crew
scope	required to operate additional passenger services between Melbourne and
	Shepparton.
Potential timing	Two options – if provided at Shepparton station – as soon as practicable
	If provided at new stabling sidings – to be integrated with new sidings project.
Likely cost	Approximately \$1 million
Potential funding	State budget allocation
source	
Project precursors	If provided at Shepparton station – none.
(where applicable)	If provided at new stabling sidings – commitment to program of works to permit
	VLocity operations to Shepparton.
Purpose and	To accommodate additional train crew required to operate additional passenger
benefits	services between Melbourne and Shepparton. Benefits include improved staff
	amenities and increased secure car parking for train crews.
Timing	Necessary to support additional Shepparton line services whenever introduced.
implications	
Network and	As above
operational	
implications	
Explanatory notes	

Project high level	Craigieburn to Seymour - provision of Automatic Block signalling. Involves
description and	provision of new signalling system to replace existing outmoded Double Line Block
scope	safeworking system Includes TPWS (Train Protection and Warning System) overlay.
Potential timing	As soon as practicable
Likely cost	Approximately \$25 million
Potential funding	State Budget allocation
source	
Project precursors	None
(where applicable)	
Purpose and	To permit operation of more frequent services (including express passenger and
benefits	freight services) between Melbourne, Seymour and Shepparton. Benefits include
	enhanced safety and increased overall operating flexibility and efficiency.
Timing	Needs to be in place prior to commencement of additional Shepparton passenger
implications	services operated by VLocity railcars, particularly if some of these are express
	services interspersed with Seymour stopping services.
Network and	The existing manual Double Line Block safeworking system is inflexible and can only
operational	operate when block stations are staffed. When all such stations at manned,
implications	minimum headways for follow-on movements are approximately 20 minutes for
	passenger services and up to 30 minutes for freight trains. For satisfactory
	interspersing of express and stopping trains, general minimum headways of around
	10 minutes and nearer to 5 minutes on the approach to Seymour are required.
	Closer headways may also be required between Craigieburn and Wallan to
	accommodate additional services in that line section and in anticipation of future
	electrification.
Explanatory notes	Current Double Block line sections between Craigieburn and Seymour are:
	Craigieburn-Wallan
	Wallan-Kilmore East
	Kilmore East-Broadford
	<ul> <li>Broadford-Dysart (Dysart-Seymour single line is controlled from Seymour)</li> </ul>
	This is the last remaining example of manual Double Line Block working in Australia.



Old Double Line Block safeworking instrument similar to those still in use between Craigieburn and Seymour

Project high level	Interim Wallan turnback facility - involves provision of track and signalling
description and	alterations
scope	
Potential timing	As soon as practicable - will be required by 2021
Likely cost	\$5 million (using turnouts relocated from Donnybrook)
Potential funding	State Budget allocation
source	
Project precursors	Additional commuter car parking at Wallan
(where applicable)	
Purpose and	To allow introduction of additional services between Southern Cross and Wallan to
benefits	meet burgeoning demand from stations (existing and proposed) beyond the
	electrified area at Craigieburn. Benefits include reduced overcrowding, improved
	service frequency and improved rolling stock utilisation.
Timing	Early requirement to enable additional services to operate between Southern Cross
implications	and Wallan. However, additional peak period train paths will be challenging to
	secure pending completion of Upfield diversion project. Will ultimately be replaced
	by Wallan Interchange facility when Craigieburn-Wallan electrification project is
	implemented.
Network and	Short term installation is compatible with existing locally operated Double Line
operational	Block safeworking system at Wallan or future new signalling system between
implications	Craigieburn and Seymour. Will enable operation of additional shoulder and off-
	peak services between Southern Cross and Wallan however additional peak period
	train paths may be unavailable pending completion of Upfield diversion project.
	train paths may be unavailable pending completion of opheid diversion project.
Explanatory notes	



New crossover required for Interim Wallan Turnback facility

	-
Project high level	Wallan and Donnybrook – station upgrading. Expansion of car parking at Wallan
description and	and Donnybrook, extension of Donnybrook Up platform to 160m length and
scope	miscellaneous passenger facility improvements.
Potential timing	Funded in 2017/18 State Budget allocations – construct during 2018
Likely cost	Approximately \$20 million, including property acquisition at Donnybrook
Potential funding	State budget allocation
source	
Project precursors	Property acquisition at Donnybrook
(where applicable)	
Purpose and	To improve commuter car parking capacity and passenger amenity at stations in
benefits	high patronage growth areas. Benefits are potentially increased rail market share,
	reduced station dwell time (for Melbourne-bound passengers joining at
	Donnybrook) and generally improved customer satisfaction.
Timing	Commuter car parks at both stations currently overflowing. Currently proposed car
implications	parking expansions likely to be fully utilised within a short period.
Network and	Donnybrook Up platform currently only 50 metres in length, resulting in only the
operational	first two carriages on most trains having platform access. To be increased to 160
implications	metres to conform with the general standard on most regional lines.
Explanatory notes	Donnybrook car parking – proposed increase 120 spaces currently to approx. 250.
	Wallan car parking – proposed increase 281 spaces to approximately 400.

Project high level	Beveridge – new station. Involves construction of a new twin platform station
description and	approximately 600m south of the Beveridge Road level crossing between
scope	Donnybrook and Wallan. DDA compliance will require a new subway or a
	combination of a footbridge, ramps and lifts.
Potential timing	Uncertain – depends upon timing of adjacent major property development
Likely cost	\$30 to \$80 million depending on scope
Potential funding	Developer contributions plus State Budget allocation
source	
Project precursors	Additional demand is likely to require additional services from Wallan which cannot
(where applicable)	be provided during peak periods until the Upfield diversion project is in place.
Purpose and	To meet expected travel demand in a high growth area. Benefits are potentially
benefits	increased rail market share and generally improved customer satisfaction.
Timing	As above
implications	
Network and	An additional station stop will add approximately 2 minutes to overall trip times of
operational	stopping services operating between Southern Cross and Wallan. Construction of
implications	this station will be disruptive as one or more tracks will need to be relocated over a
	distance of some 500 metres to accommodate the additional platform/s.
Explanatory notes	



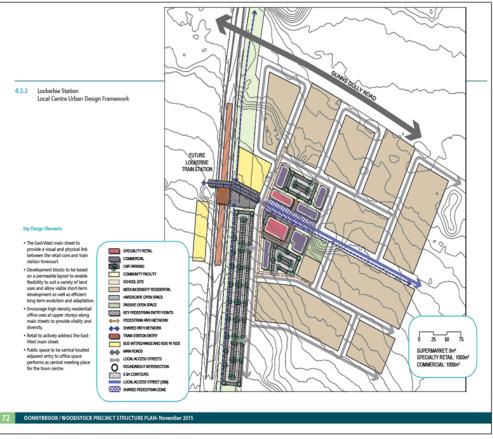
Site of new Beveridge Station as shown in Lockerbie North Precinct Structure Plan

The Shepparton-Melbourne Rail Corridor - A Guide to Proposed and Planned Infrastructure Projects

 John Hearsch Consulting Pty Ltd - July 2017
 Page 23

Project high level description and	Lockerbie – new station. Involves construction of a new twin platform station
	approximately 3km north of Donnybrook Station between Donnybrook and Wallan.
scope	DDA compliance will require a new subway or a combination of a footbridge, ramps
	and lifts.
Potential timing	Uncertain – depends upon timing of adjacent major property development
Likely cost	\$30 to \$80 million depending on scope
Potential funding	Developer contributions plus State Budget allocation
source	
Project precursors	Additional demand is likely to require additional services from Wallan which cannot
(where applicable)	be provided during peak periods until the Upfield diversion project is in place.
Purpose and	To meet expected travel demand in a high growth area. Benefits are potentially
benefits	increased rail market share and generally improved customer satisfaction.
Timing	As above
implications	
Network and	An additional station stop will add approximately 2 minutes to overall trip times of
operational	stopping services operating between Southern Cross and Wallan. Construction of
implications	this station will be disruptive as one or more tracks will need to be relocated over a
	distance of some 500 metres to accommodate the additional platform/s.

#### Explanatory notes




Location of proposed new Lockerbie Station as shown in the Donnybrook/Woodstock Precinct Structure Plan

Project high level	Dysart-Seymour - duplication of Goulburn River bridge. Potential scheme is to
description and	construct a second double track bridge for the ARTC standard gauge interstate
scope	corridor and re-convert the 1942 bridge for use by regional passenger services
Potential timing	Likely to be required within 10 years
Likely cost	\$50 million
Potential funding	State Budget allocation and Commonwealth equity contribution to ARTC
source	
Project precursors	None
(where applicable)	To improve everall corridor conceits and enhance corridor reliability. Deposite
Purpose and benefits	To improve overall corridor capacity and enhance service reliability. Benefits
Sellents	include ability to operate more frequent services on the Seymour corridor and
	elimination of an operational bottleneck that can degrade service reliability.
Timing implications	This 4km short section of single line between Dysart and Seymour has the potential
Implications	to become an operational bottleneck given expected opening of the Melbourne-
	Brisbane Inland Railway in 2024 and anticipated additional Melbourne to Seymour
	and Shepparton passenger services from around 2021 onwards.
Network and	As above.
operational implications	
Explanatory notes	This project is complementary to proposed Seymour track and signalling alterations
	and Craigieburn-Seymour provision of Automatic Block Signalling projects detailed
	previously.
Second Gou constructed converted to 1961 - prov	In a Goulburn River bridge to add gauge single line aut Junction to Seymour Uburn River bridge to standard gauge trafk to standard gauge tracks

 The Shepparton-Melbourne Rail Corridor - A Guide to Proposed and Planned Infrastructure Projects

 John Hearsch Consulting Pty Ltd - July 2017
 Page 25

Project high level	Essendon – Buckley Street level crossing removal. Involves lowering of Buckley
description and	Street to provide a three lane underpass under the railway at Essendon Station
scope	without changing the grade line of the railway.
Potential timing	Due for completion 2019
Likely cost	\$100+ million
Potential funding	State Budget allocation
source	
Project precursors	None
(where applicable)	
Purpose and	To eliminate a road traffic bottleneck and safety hazard for road users and
benefits	pedestrians. Benefits are expected to be reduced traffic delays, enhanced safety for
	road and rail users, improved access for rail passengers and general improvement
	of the surrounding urban environment.
Timing	Needs to be coordinated with Glenroy Road, Glenroy grade separation project to
implications	minimise train service disruptions during construction.
Network and	Works will facilitate construction and operation of separate Essendon Station
operational	turnback facility.
implications	
Explanatory notes	



Artist's impression of proposed grade separation at Buckley Street, Essendon

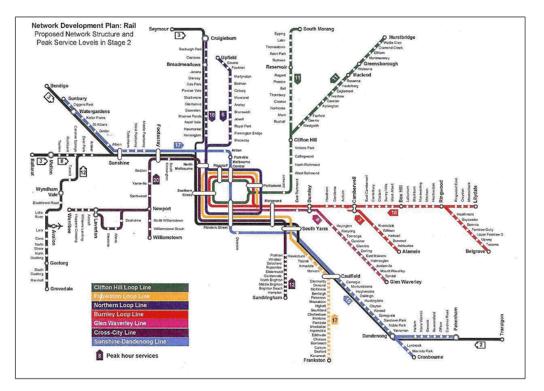
Project high level	Essendon – turnback facility. Involves re-arrangement of Essendon station track
description and	layout and signalling and extension of Platform 1 for re-use as the through platform
scope	for Metro trains from Craigieburn to the CBD.
Potential timing	Planned for 2024 to coincide with Melbourne Metro completion
Likely cost	Approximately \$40 million
Potential funding	State Budget allocation
source	
Project precursors	None
(where applicable)	
Purpose and	To improve overall network capacity and resilience. Benefits include reduced
benefits	overcrowding through better balancing of passenger loading on the Craigieburn
	corridor and improved reliability through reduced station dwell time and enhanced
	ability to recover from unplanned delays.
Timing	Operation of Essendon as a terminating and originating station is an integral part of
implications	the Melbourne Metro Operations Plan, anticipated for introduction between 2024
	and 2026.
Network and	Essendon "short starter" services are to be introduced to balance passenger
operational	loadings on Craigieburn line services. High passenger demand growth north of
implications	Essendon coupled with significant property densification occurring inbound from
	Essendon means that most peak trains are already full by Essendon to the extent
	that shorter journey passengers could not otherwise be accommodated.
Explanatory notes	

Project high level description and	Glenroy – Glenroy Road level crossing removal. This is a significant project as it will involve lowering the railway through Glenroy by about 8 metres and building a new
scope	station at the lower level some 200 metres closer to Melbourne than at present.
Potential timing	Scheduled for completion in 2019
Likely cost	Around \$150-180 million
Potential funding source	State Budget allocation
Project precursors (where applicable)	None
Purpose and	To eliminate a road traffic bottleneck and safety hazard for road users and
benefits	pedestrians and provide modern station facilities. Benefits are expected to be
	reduced traffic delays, enhanced safety for road and rail users, improved amenity
	and access for rail passengers and general improvement of the surrounding urban
	environment.
Timing	Needs to be coordinated with Buckley Street, Essendon grade separation project to
implications	minimise train service disruptions during construction.
Network and	The nature of this project will require significant disruptions to normal services
operational	during construction. This could be minimised by constructing a temporary station
implications	and tracks in the present car park area but it is not known at the present time
	whether this, or an extended shutdown of the line is the preferred approach.
Explanatory notes	



<u>Glenroy Station and Glenroy Road level crossing</u> The railway is to be lowered through this area and re-located approximately 200 metres towards Melbourne (to the right in the picture and with new platforms beneath the present level crossing)

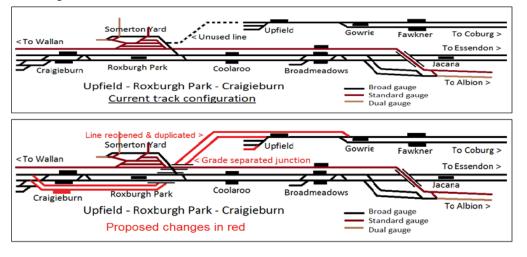
Project high level	Melbourne Metro completion. At its heart, the Melbourne Metro (MM) project
description and	involves construction of 9km of twin tunnels from South Kensington to South Yarra
scope	to connect the present Sunbury and Dandenong rail corridors via five new stations
	at Arden, Parkville, CBD North CBD South and Domain. There are also various
	peripheral works in other corridors.
Potential timing	Nominal completion is by 2026, however all present programming is based on a
	target for actual completion by 2024.
Likely cost	Estimated at \$10.9 billion.
Potential funding	Presently from State Budget allocations, although a Commonwealth Government
source	contribution is still possible.
Project precursors	Caulfield-Dandenong-Cranbourne/Pakenham corridor upgrading project, including
(where applicable)	new rolling stock and a major train stabling and maintenance facility at Pakenham
	East are major pre-requisites for the MM project. Others are new train stabling
	facilities at Kananook (near Frankston) and at Calder Park.
Purpose and	To untangle the central core of the metropolitan rail network and significantly
benefits	increase capacity on key rail corridors, including those serving high growth areas.
	Benefits include much improved service levels on multiple rail corridors, the ability
	to operate longer and higher capacity trains and improved reliability across the
	network. Also improves overall public transport access and attractiveness and
	provides significant development opportunities around new underground stations.
Timing	Much of the existing network linked to the Northern and Caulfield city underground
implications	loop lines are operating at or near full capacity, with the majority of these lines also serving Melbourne's major growth areas. This also applies to the Werribee
	corridor. Significant relief by way of providing more than a very small number of
	additional peak period services will not be possible until both Sunbury and
	Dandenong line services are removed from the city underground loop.
Network and	Completion of the MM project will result in a substantial re-configuration of the
operational	metro network and services. The result will be significant additional capacity, both
implications	on the Sunbury-Dandenong/Cranbourne/Pakenham corridor, but also on the
	Sandringham, Frankston, Upfield, Craigieburn, Williamstown and Werribee lines,
	with the latter potentially extended to Wyndham Vale. In addition, it will also
	accommodate extension of metro electrified services to Melton (and possibly
	Bacchus Marsh), which will connect into the main MM corridor at Sunshine. In turn,
	this will open up additional capacity on the Regional Rail Link lines serving
	Wyndham Vale, Geelong, Ballarat and Bendigo. The enhanced MM corridor will
	also provide capacity for the proposed extension of the Cranbourne line to Clyde.
Explanatory notes	There are a number of peripheral projects which are included in the overall MM
	funding package. These include:
	<ul> <li>Additional terminating platform at Sandringham</li> </ul>
	Cheltenham turnback facility
	Essendon turnback facility
	A third platform at West Footscray
	Gowrie turnback facility
	Platform extensions at nominated stations Middle Footscray to Sunbury
	Traction power upgrading South Kensington to Sunbury



Melbourne's rail network after completion of Melbourne Metro as shown in PTV's 2012 Network Development Plan

Project high level	Upfield line diversion comprising:
description and	Signalling upgrading North Melbourne-Upfield for express services
scope	Gowrie-Upfield duplication
	Relocation of Upfield stabling facilities
	Upfield-Roxburgh Park rehabilitation and duplication
	Roxburgh Park –grade separated junction
	Roxburgh Park – Craigieburn quadruplication
	Craigieburn – additional platforms
	This is a complex project which, in the first instance, is designed to provide regional trains to
	and from Seymour and Shepparton with both existing and potentially additional peak period
	train paths between Southern Cross and Craigieburn. The drivers for this project are that:
	(i) substantially increased metro services will be operating on the Craigieburn line post
	completion of the Melbourne Metro project, effectively crowding out capacity to
	support regional services via Broadmeadows and Essendon;
	(ii) rapid growth in patronage from stations between Donnybrook and Wallan will
	require the introduction of "short starter" trains from Wallan by 2021;
	(iii) additional services are proposed for progressive introduction to/from both
	Seymour and Shepparton
	This project is also a precursor to the Craigieburn to Wallan electrification project* with
	Wallan electric services to also operate via Upfield. This will also require electrification of the
	rehabilitated tracks between Upfield and Roxburgh Park.
Potential timing	Highly desirable by 2023 and no later than MM opening between 2024 and 2026.
Likely cost	\$600-700 million
Potential funding	State Budget allocation
source	
Project precursors	None
(where applicable)	
Purpose and benefits	To enable retention and growth in availability of train paths for north-eastern regional
	services. Benefits include capacity for additional services, faster running for north-eastern
	regional services through the metropolitan area and improved passenger facilities at
The test test beauties	Craigieburn.
Timing implications	Considered essential for implementation prior to, or at least concurrent with Melbourne
Network and	Metro project commissioning. When Melbourne Metro opens, the Upfield corridor will have only 6 trains per hour, thus
Network and operational	when Melbourne Metro opens, the Upfield corridor will have only 6 trains per hour, thus enabling additional regional services to obtain train paths. This will provide a suitable interim
implications	solution until Wallan electrification eventuates. Opening of the Upfield diversion will require
implications	all regional trains to stop at Craigieburn in lieu of Broadmeadows to provide suitable
	interchange with metro services.
Explanatory notes	* Currently anticipated timeline for Wallan electrification is around 2030.
Explanatory notes	Currently anticipated timeline for Wallan electrification is around 2050.

Diagrams of the current arrangements between Craigieburn, Broadmeadows and Upfield and the proposed reconfiguration are shown below.



The Shepparton-Melbourne Rail Corridor - A Guide to Proposed and Planned Infrastructure Projects

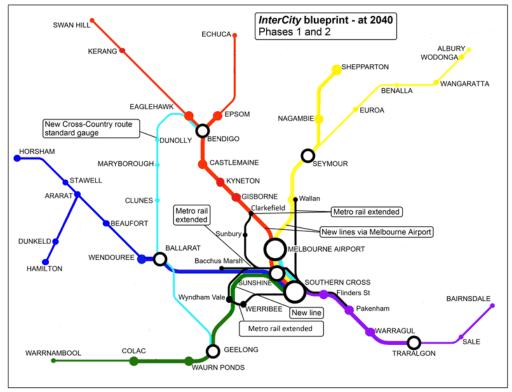
 John Hearsch Consulting Pty Ltd - July 2017
 Page 31

Project high level	Craigieburn – Wallan electrification. Involves extension of 1500 vDC overhead
description and	traction infrastructure from Upfield to Roxburgh Park and from Craigieburn to
scope	Wallan to enable introduction of metropolitan train services on these line sections.
	Includes construction of several electrical sub-stations en route and additional
	platforms and train stabling facilities at Wallan.
Potential timing	Around 2030
Likely cost	Approximately \$500 million, excluding rolling stock.
Potential funding	State Budget allocations
source	
Project precursors	New stations at Lockerbie and Beveridge
(where applicable)	
Purpose and	To provide required capacity to accommodate high levels of patronage increase
benefits	from growth areas in Melbourne's north. Benefits include provision of essential
	public transport infrastructure for residents of Melbourne's outer northern suburbs
	and capacity to provide services to meet forecast demand.
Timing	Ideally, this project should coincide with completion of the proposed link from
implications	Wallan to the CBD via Melbourne Airport.
Network and	Wallan metro services are planned to operate via Upfield to and from the CBD,
operational	while services to and from Craigieburn will continue to operate via Essendon and
implications	Broadmeadows. If the diversion of north-eastern regional trains via Melbourne
	Airport has not been achieved prior to implementation of Wallan electrification,
	these services will face the same challenges of achieving a satisfactory passage
	through the metropolitan area via Upfield as will be the case via Broadmeadows
	when the Melbourne Metro project is commissioned.
Explanatory notes	

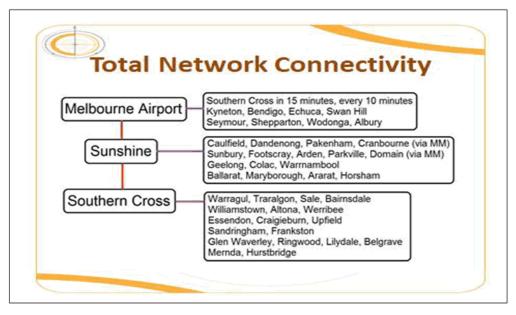
Project high level	Southern Cross – Melbourne Airport railway. The AirTrain proposal illustrated
description and	below developed by the Rail Futures Institute involves a new dedicated heavy rail
scope	corridor between Southern Cross and Melbourne Airport with a single intermediate
	station at Sunshine. Underground sections in twin tunnels would be between
	Southern Cross and West Footscray, between Sunshine and North Sunshine and
	through Melbourne Airport with underground stations at Sunshine and at the
	Airport. Other sections would be at grade or on elevated structures. Stabling and
	servicing facilities for trains using the Airport Railway corridor would be provided at
	Tottenham.
Potential timing	Late 2020s
Likely cost	\$6 billion
Potential funding	Combination of State and Commonwealth Budget allocations and private sector
source	financing
Project precursors	None
(where applicable)	
Purpose and	To provide a high quality and future proofed link from the CBD to Melbourne
benefits	Airport fully segregated from the metropolitan network, with capacity to also
	accommodate regional and future high speed services and with comprehensive
	network connectivity. Benefits include rapid access from the CBD to the Airport,
	good connectivity with all metro and regional lines and potential removal of
	regional trains from two metro corridors with benefits to both.
Timing	Principal drivers are ongoing and projected rapid growth in passenger throughput at
implications	Melbourne Airport and expected absorption of increased Tullamarine Freeway
	capacity within 5-10 years.
Network and	The proposed Southern Cross to Melbourne Airport corridor is planned as a
operational	dedicated railway operated fully independently from the metropolitan network.
implications	The corridor would subsequently extended from the Airport to connect to the
	Bendigo line at Clarkefield and the north-eastern lines at Wallan, enabling regional
	services on these corridors to be integrated with the proposed frequent CBD to
	Melbourne Airport shuttle services. This will have an aggregate requirement to
	operate 14 trains per hour in each direction. In addition, the corridor would be
	engineered to support the future operation of up to 4 High Speed Trains per hour in
	each direction between Melbourne, Canberra and Sydney.



 John Hearsch Consulting Pty Ltd - July 2017
 Page 33

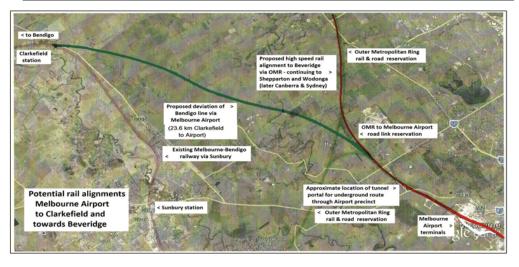


Rail Futures Institute InterCity proposal showing Bendigo and north-eastern corridors via Melbourne Airport



Slide showing overall rail network connectivity from proposed Melbourne Airport line

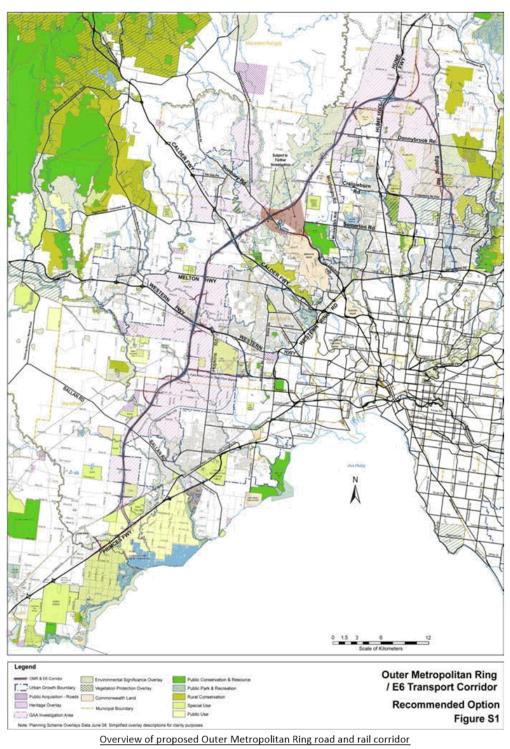
Burtout htel local	
Project high level	Melbourne Airport – Oaklands Junction link. This is a new 4.5km section of railway
description and	that will be needed to connect the northern end of the underground corridor
scope	through Melbourne Airport with the Outer Metropolitan Ring (OMR) reservation in
	the vicinity of Oaklands Junction, thereby creating the required corridor for north-
	eastern and future High Speed Trains to be linked to Melbourne via Melbourne
	Airport. Portion of this corridor will also be used for Bendigo line trains connecting
	with the existing Bendigo rail corridor at Clarkefield. It is also likely to be partly co-
	located with proposed road connection between Melbourne Airport and the OMR.
Potential timing	Early 2030s.
Likely cost	Approximately \$300 million
Potential funding	State and/or Commonwealth Budget allocations – also some prospect of private
source	sector financing involvement
Project precursors	Corridor identification and protection and CBD to Melbourne Airport rail link
(where applicable)	
Purpose and	Provides essential connection between Melbourne Airport and new corridors
benefits	linking to the Bendigo and north eastern lines. Benefits come from a greenfield
	high speed specific purpose corridor designed to minimise journey time and provide
	long term future proofed capacity to accommodate foreseeable demand.
Timing	VicRoads had sought to provide a Public Acquisition Overlay (PAO) over the
implications	proposed road connection between Melbourne Airport and the OMR (Hume
	Planning Amendment C190) however notwithstanding Planning Panel support, the
	Amendment was refused by the Minister. The proposal needs to be re-visited
	ASAP, but this time in conjunction with the proposed rail connection.
	Once the proposed CBD to Melbourne Airport link has been funded and is in
	implementation mode, there will be substantial advantages in progressing
	implementation of this section of the corridor as an early subsequent stage.
Network and	This project, in conjunction with the Melbourne Airport rai link and the OMR
operational	connection to Wallan will result in all north-eastern regional services being removed
implications	from the metropolitan network, thus freeing up additional paths for metro trains
	and facilitating trip time reductions for regional services.



 The Shepparton-Melbourne Rail Corridor - A Guide to Proposed and Planned Infrastructure Projects

 John Hearsch Consulting Pty Ltd - July 2017
 Page 35

Project high level description and scope	<b>Oaklands Junction – Wallan link (via OMR).</b> The reserved Outer Metropolitan Ring corridor has been designed to accommodate multiple road lanes and up to four rail lines – nominally two for passenger and two for freight services. The two passenger rail lines would provide the essential connection between Oaklands Junction and Wallan to be used by all north-eastern trains and future interstate High Speed Trains (HSTs)
Potential timing	Early 2030s
Likely cost	Approximately \$700 million
Potential funding	State and/or Commonwealth Budget allocations – also some prospect of private
source	sector financing involvement
Project precursors	CBD to Melbourne Airport rail link, Melbourne Airport to Oaklands Junction rail link,
(where applicable)	Craigieburn-Wallan electrification and the Wallan interchange facility
Purpose and	Completes essential connection between Oaklands Junction and Wallan utilising the
benefits	reserved OMR corridor. Benefits come from a greenfield high speed specific
	purpose corridor designed to minimise journey time and provide long term future
	proofed capacity to accommodate foreseeable demand.
Timing	To make the full north-eastern regional passenger services work effectively,
implications	Craigieburn to Wallan electrification and the Wallan interchange facility need to
	also be in place so that efficient regional/metropolitan rail network connectivity is
	provided.
Network and	This project, in conjunction with the Melbourne Airport rai link and the Airport to
operational	Oaklands Junction connection will result in all north-eastern regional services being
implications	removed from the metropolitan network, thus freeing up additional paths for metro
	trains and facilitating trip time reductions for regional services.
Explanatory notes	See map of overall proposed OMR alignment on next page



(Proposed connections between the OMR and Melbourne Airport are in the pink shaded area)

Project high level	Wallan Interchange facility and train stabling. This project would be designed to
description and	
scope	provide the essential passenger interface between regional and metropolitan
	services once north-eastern regional services are diverted via Melbourne Airport
	and metropolitan electrified services are extended from Craigieburn to Wallan. It is
	envisaged that the facility would provide easy cross-platform interchange between
	these services. It would also provide major park and ride and bus interchange
	facilities together with a train stabling depot for metropolitan trains.
Potential timing	Around 2030
Likely cost	Around \$150 million
Potential funding	State Budget allocation
source	
Project precursors	Needs to be concurrent with Craigieburn-Wallan electrification
(where applicable)	
Purpose and	To provide a high standard passenger interchange between metropolitan regional
benefits	services once Wallan electrification is in place. Benefits include enhanced
	passenger amenity and seamless connections between metro and regional services,
	enabling regional services to operate non-stop from Wallan via Upfield or
	subsequently, Melbourne Airport.
Timing	The facility will be required once electrification is extended to Wallan, irrespective
implications	of the timing of the diversion of regional trains via Melbourne Airport.
Network and	Once electrification is extended to Wallan, it is expected that north-eastern trains
operational	will stop there for interchange with metro services, irrespective of whether regional
implications	trains are diverted via the Airport or, at that stage, continue to operate via
	Craigieburn and Upfield. In addition, Wallan electrification will necessitate
	provision of a train stabling facility while the expected population growth in Wallan
	will justify a major park and ride facility and bus interchange.
Explanatory notes	

Project high level	Wallan – Seymour track upgrade Class 2 to Class 1 using gauge convertible		
description and	sleepers. This project is to bring the Wallan-Seymour broad gauge corridor to a full		
scope	Class 1 standard for the operation of VLocity railcars and future regional trains to		
	operate at 160km/h, consistent with other regional trunk corridors. The scope of		
	work will involve formation and ballast rectification, new gauge convertible		
	concrete sleepers and new 60kg/m continuously welded rail. The project should		
	also include minor alignment improvements to eliminate or reduce speed		
	restrictions on curves and improved security of the rail corridor.		
Potential timing	Mid to late 2020s		
Likely cost	Approximately \$120 million		
Potential funding	State Budget allocation		
source			
Project precursors	Replacement of Double Line Block safeworking with Automatic Block Signalling		
(where applicable)	system		
Purpose and	To provide robust, low maintenance track with long term capacity to accommodate		
benefits	all regional passenger services, initially at up to 160km/h and engineered for		
	eventual 200km/h operation, subject to curvature limits. Benefits include reduced		
	trip times, smoother ride and enhanced general safety and security along the rail		
	corridor.		
Timing Must be in place ahead of proposed gauge conversion and diversion of i			
implications	eastern regional services via Melbourne Airport		
Network and	In conjunction with new signalling, will reduce train running times resulting in		
operational	capacity increases in terms of additional train path availability on the corridor.		
implications	Reduced trip times will also improve train crew productivity and asset utilisation.		
Explanatory notes			

Project high level	Wallan – Seymour – Shepparton standard gauge conversion. Assuming prior		
description and	installation of gauge convertible concrete sleepers between Wallan and Seymour,		
scope	this project involves repositioning of rails to provide standard (1435mm) instead of		
	broad gauge (1600mm) track. It also involves associated conversion of track		
	through level crossings, passenger platforms and on bridges, and of turnouts. It will		
	also involve track alterations at Seymour enable Albury line trains to access the		
	former broad gauge tracks between Wallan and Seymour.		
Potential timing Early 2030s			
Likely cost	Approximately \$90 million assuming adequate preparatory works are undertaken as		
	part of the upgrading of these line sections including prior installation of gauge		
	convertible concrete sleepers between Wallan and Seymour as part of Class 1 track		
	upgrade project.		
Potential funding	State and Commonwealth Budget allocations		
source			
Project precursors	Wallan-Seymour track upgrading to Class 1 and Seymour-Shepparton track		
(where applicable)	upgrading to Class 2 and new signalling Wallan to Seymour.		
Purpose and	To further integrate the State and national standard gauge networks and for		
benefits	consistency with the proposed Melbourne Airport rail link, Melbourne-Brisbane		
	Inland Railway and future HSR. Benefits include increased rail freight efficiency and		
	competitiveness and seamless service potential for freight and passenger		
	operations across state borders.		
Timing	Must be coordinated with implementation of diversion of regional trains at Wallan		
implications	to operate via Melbourne Airport. Earlier conversion would require all Seymour		
	and Shepparton passenger services to utilise the ARTC interstate line south of		
	Seymour and thus be diverted to run via the ARTC interstate corridor between		
	Southern Cross and Seymour, resulting in almost certain severe performance		
	degradation.		
	Must also be coordinated with gauge conversion of the Shepparton-Tocumwal and		
	desirably, the Toolamba-Echuca-Deniliquin line sections which conversely, would		
	result in all freight services being diverted to the ARTC corridor to the south of		
	Seymour.		
Network and	Will improve utilisation of the former broad gauge tracks between Wallan and		
operational	Seymour by virtue of adding Albury regional services to that corridor. Conversely,		
implications	removal of Albury passenger services south of Seymour will open up additional		
	paths for freight services on the ARTC interstate corridor between Melbourne and		
	Seymour.		
Explanatory notes	Critical that this project be undertaken to coincide with diversion of north eastern		
	passenger services via Melbourne Airport – there are significant downsides for		
	Shepparton passenger services if undertaken earlier.		
	and particular services in an activation cannets		

Project high level	Shepparton – Tocumwal and (if reopened) Shepparton-Dookie standard gauge		
description and	conversion. This project involves repositioning of rails to provide standard		
scope	(1435mm) instead of broad gauge (1600mm) track. It also involves associated		
	conversion of track through level crossings, passenger platforms and on bridges,		
	and of turnouts. Some structural modifications may also be needed to the Murray		
	River bridge at Tocumwal.		
Potential timing	Early 2030s		
Likely cost	Approximately \$40 million (\$50 million if Shepparton-Dookie included)		
Potential funding	State and Commonwealth Budget allocations		
source			
Project precursors	Wallan-Seymour track upgrading to Class 1 and Seymour-Shepparton track		
(where applicable)	upgrading to Class 2 and new signalling Wallan to Seymour.		
Purpose and To further integrate the State and national standard gauge networks			
benefits consistency with the proposed Melbourne Airport rail link, Melbourne			
	Inland Railway and future HSR. Benefits include increased rail freight efficiency and		
	competitiveness and seamless service potential for freight and passenger		
	operations across state borders.		
Timing	As for Wallan-Seymour-Shepparton gauge conversion		
implications			
Network and	Will result in Tocumwal (and Dookie if reopened) freight services being diverted to		
operational	the ARTC interstate corridor south of Seymour.		
implications			
Explanatory notes	Critical that this project be undertaken to coincide with diversion of north eastern		
	passenger services via Melbourne Airport – there are significant downsides for		
	Shepparton passenger services if undertaken earlier.		

Project high level	Toolamba – Echuca – Deniliquin standard gauge conversion. This project involves	
description and	repositioning of rails to provide standard (1435mm) instead of broad gauge	
scope	(1600mm) track. It also involves associated conversion of track through level	
	crossings, passenger platforms and on bridges, and of turnouts. Unless (or until)	
	the Melbourne-Bendigo-Echuca corridor is converted to standard gauge, will	
	require the provision of dual gauge trackwork in Echuca Yard.	
Potential timing	Early 2030s	
Likely cost	Approximately \$50 million	
Potential funding	State Budget allocation	
source		
Project precursors	Wallan-Seymour-Shepparton and Shepparton-Tocumwal gauge conversion.	
(where applicable)		
Purpose and	To further integrate the State and national standard gauge networks and for	
benefits	consistency with the proposed Melbourne Airport rail link, Melbourne-Brisbane	
	Inland Railway and future HSR. Benefits include increased rail freight efficiency and	
	competitiveness and seamless service potential for freight and passenger	
	operations across state borders.	
Timing	Similar to Wallan-Seymour-Shepparton and Shepparton-Tocumwal gauge	
implications	conversion except that, if delayed, broad gauge trains would still be able to access	
	the Echuca-Deniliquin line via Bendigo – unless (or until) the Melbourne-Bendigo-	
	Echuca corridor is also converted to standard gauge.	
Network and	Will result in Echuca/Deniliquin freight services being diverted to the ARTC	
operational	interstate corridor south of Seymour.	
implications	,	
Explanatory notes		

GREATER SHEPPARTON GREATER FUTURE



# **MINUTES**

FOR THE GREATER SHEPPARTON CITY COUNCIL

## **ORDINARY COUNCIL MEETING**

HELD ON TUESDAY 18 APRIL, 2017 AT 5.30PM

IN THE MOOROOPNA EDUCATION AND ACTIVITY CENTRE 23 ALEXANDRA STREET, MOOROOPNA

COUNCILLORS:	
Cr Dinny Adem (Mayor)	
Cr Kim O'Keeffe (Deputy Mayor)	
Cr Seema Abdullah	
Cr Bruce Giovanetti	
Cr Chris Hazelman	
Cr Les Oroszvary	
Cr Dennis Patterson	
Cr Fern Summer	
Cr Shelley Sutton	

## VISION

A THRIVING ECONOMY IN THE FOODBOWL OF VICTORIA WITH EXCELLENT LIFESTYLES, INNOVATIVE AGRICULTURE A DIVERSE COMMUNITY AND ABUNDANT OPPORTUNITIES



# GREATER

#### 10. SUSTAINABLE DEVELOPMENT DIRECTORATE

#### 10.11 Passenger Rail - Services Project and Economic Impact Study Reports

**Disclosures of conflicts of interest in relation to advice provided in this report** Under section 80C of the *Local Government Act 1989* officers and persons engaged under a contract providing advice to Council must disclose any conflicts of interests, including the type and nature of interest.

No Council officers or contractors who have provided advice in relation to this report have declared a conflict of interest regarding the matter under consideration.

#### Council Officers involved in producing this report Author: Principal Strategic Transport Planner Proof reader(s): Acting Team Leader Strategic Planning, Manager Building and Planning Approved by: Director Sustainable Development

#### Executive Summary

This report provides the results of two studies designed to strengthen and underpin Council's work advocating for improved passenger rail services between Shepparton and Melbourne and seeks endorsement of the reports' findings.

Shepparton is now served by four return rail services to Melbourne on weekdays and two on weekends with an average journey time of 2½ hours. This service level is still considerably below what Shepparton needs or that is commensurate with other regional centres in Victoria.

As such, Council officers seeking a sustainable service upgrade that delivers at least eight daily services and reduced travel times to around two hours, with modern VLocity carriages. Two studies were commissioned to look at the infrastructure costs and economic benefits of increasing passenger rail services to eight daily services and a travel time closer to two hours.

#### Shepparton Passenger Services Project Report

This report outlines short and medium term opportunities for substantial improvement on the current arrangements but is dependent upon, and influenced by, developments in the metropolitan area. In addition that delivering eight daily services has a lead-in time of up to five years and requires additional rolling stock and infrastructure improvements at the cost of around \$186m.

Shepparton Passenger Rail Improvements Economic Impacts Study This study demonstrates that an increase in passenger demand of 150%, which would be a reasonable expectation based on other strategic rail projects, would result in a Benefit Cost Ratio of 0.87.

The Council has written to the Minister for Transport, Hon Jacinta Allan to request that the Government fund Public Transport Victoria to undertake the necessary business case as required by the Department of Treasury and Finance for the infrastructure upgrades in the 17/18 State Budget. This will ensure that the rail upgrade project is ready for capital funding in the 18/19 State budget.

The Council has also requested an additional 5<sup>th</sup> weekday return service and that three additional weekend return services be introduced as part of the 17/18 State budget, as these services can be introduced without any infrastructure works.

Minutes - Ordinary Council Meeting - 18 April 2017

- 171 -



#### 10.11 Passenger Rail - Services Project and Economic Impact Study Reports (continued)

#### Moved by Cr O'Keeffe Seconded by Cr Patterson

That the Council:

- notes the contents of the Passenger Rail Services Report and associated costs of \$186m for achieving 8 daily return services;
- 2. notes the contents of the Passenger Rail Economic Impact Study Report;
- endorse the findings of both reports as the basis for communication activity and securing the investment;
- 4. write to the Minister for Transport, Hon Jacinta Allan, to request that the infrastructure upgrades to the Shepparton rail corridor are included in the 2018/2019 State Budget.

CARRIED.

#### Background

The Seymour/ Shepparton corridor is the only regional rail corridor in Victoria that was not part of the former Regional Fast Rail (RFR) project (2002-6). Along with additional significant investment though the Regional Rail Link project, RFR brought major service improvements and consequential growth to Geelong, Ballarat and Bendigo. The Shepparton region has therefore been disadvantaged relative to these regional centres.

Shepparton is a fast growing and thriving regional city with potential for further growth as a regional service and economic centre. With a population of 67,000, Shepparton serves a wide hinterland of over 230,000, including a catchment that stretches into southern New South Wales. Shepparton's population is set to continue to grow and, with investment in services such as the expanded Goulburn Valley Base Hospital, Shepparton Law Courts and continuing expansion of GOTAFE and LaTrobe University, its role as a regional service centre will increase. By contrast, the current passenger rail service is a serious impediment to access to these key services and a barrier to stronger links with metropolitan Melbourne for our community.

Although currently categorised as a long haul rail service, Council believes that Shepparton should be viewed along with other regional centres such as Bendigo and Ballarat. Shepparton is only 182km from Melbourne and the corridor, if upgraded, has the potential to offer a sub-two hour journey time to Melbourne. As Shepparton continues to grow, and its importance as a regional centre is strengthened, the need for increased rail passenger capacity will continue to grow.

In order to bring the service for Greater Shepparton into line with other comparable regional cities, a sustainable service upgrade that delivers at least eight daily services and reduced travel times to around two hours, with modern VLocity carriages, is required. These improvements would deliver security of service and journey times that compete with car travel and rolling stock that meets modern passenger requirements. Insufficiencies in rail service provision have a range of impacts on our communities.

Minutes - Ordinary Council Meeting - 18 April 2017

- 172 -



#### 10.11 Passenger Rail - Services Project and Economic Impact Study Reports (continued)

For many Greater Shepparton residents, rail travel is the primary mode of transport to access specialist services only available in Melbourne. The residents of surrounding regions including the Moira, Campaspe, Strathbogie and southern New South Wales municipalities, who connect with the rail services between Shepparton and Melbourne, are impacted by the poor number and quality of services. Tourism and economic opportunities are thought to be negatively impacted by the minimal number of services available from Melbourne to Shepparton. Rail limitations also prevent Greater Shepparton from fully realising its regional growth potential, which is a key policy objective of the State Government's planning framework, thereby helping to relieve the increasing population density issues in metropolitan Melbourne.

#### Shepparton Passenger Services Project Report

Council engaged GHD Australia and John Hearsch Pty Ltd to undertake a review of the constraints and options for achieving a service with eight daily return trains and a travel time of around two hours, and to provide a robust cost estimate for this service.

The Passenger Rail Services Project reviewed service options and the capital and operating costs involved in securing eight daily return rail services to Melbourne on weekdays and weekends with a journey time approaching two hours.

From late January 2017 Shepparton received a fourth return rail service on week days. There are still two rail services at weekends. This service improvement has been achieved without the need to provide additional network rolling stock, with the exception of one new VLocity service to Geelong. As the service is an extension of an already well patronised commuter service, serving all stations to Seymour, the additional service already operates at close to its 370 seat capacity, with a journey time of up to 2:50 hours.

Stations served by Seymour commuter services, especially Wallan and Donnybrook, are experiencing rapid commuter passenger growth and residential development along the route is expected to grow at a rapid rate. Two additional stations at Craigieburn and Wallan in the next few years will see any additional benefit to the Shepparton service rapidly eroded.

The report summarises the future key anticipated issues and changes expected to influence journey times, capacity and route options to Shepparton, including:

- a major project to reopen and upgrade a former freight line between Roxburgh Park/ Somerton and Upfield, with line duplication, an additional platform and stabling at Upfield;
- line electrification between Upfield and Roxburgh Park and Craigieburn to Wallan; and
- a potential high speed rail corridor via Melbourne Airport Figure 2 below from the Passenger Rail Service Plan Report (Attachment 1) illustrates the potential future rail corridors via Tullamarine Airport.

Minutes - Ordinary Council Meeting - 18 April 2017

- 173 -

### 10.11 Passenger Rail - Services Project and Economic Impact Study Reports (continued)

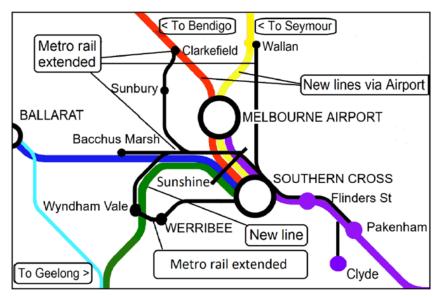


Figure 2 - Rail Futures Institute concept for Bendigo, Seymour, Shepparton and Albury trains to operate via Melbourne Airport

Within this context, short and medium term opportunities exist for substantial improvement on the current arrangements. These improvements and associated costs are summarised below.

#### Options for Service Improvement

Options for progressive improvements are available, but these are significantly dependent upon and influenced by developments in the metropolitan area. In the absence of other actions, the anticipated operation of additional metropolitan services and later electrification of service to Wallan, Beveridge and Donnybrook will impede Shepparton services.

Five service options are considered in the report. Table 1 from the report (Attachment 1) summarises the options explored and likely timescales.

Minutes - Ordinary Council Meeting - 18 April 2017

- 174 -



#### 10.11 Passenger Rail - Services Project and Economic Impact Study Reports (continued)

#### Table 1 – Potential service improvements, rolling stock types & timeframes

Scenario	Operation	Assumed rolling stock type	No. of cars to operate service	Possible timeframe
Current	January 2017 timetable	Loco-hauled N sets (N/Z cars)	1 x 4-cars 1 x 5-cars	2017
1	Five return services	Loco-hauled N sets (N/Z cars)	1 x 4-cars 1 x 5-cars	1 to 2 years
2A	Eight return services	VLocity sets	4 x 3-cars	2021 - 2022
2B/3	Eight/nine return services	VLocity sets	4 x 3-cars	2B 2023 - 2025 3 2027 - 2030
4	10+ return services via Melbourne Airport	Bi-modal sets	5 x 3-cars	Long term 2030+

The most important of these, Scenario 2A, involves new VLocity railcars operating to Shepparton to provide faster and more frequent services, has a lead-in time of up to five years.

#### Infrastructure for Scenario 2A

Scenario 2A requires deployment of VLocity railcars (see below). This will rely on infrastructure upgrades as follows:

- track and signalling alterations at Seymour to enable simultaneous train arrivals in each direction and side-track terminating trains;
- upgrading of 32 level crossings that do not meet current safety standards;
- modest track upgrading to allow VLocity operation at 130km/h;
- construction of a new remotely controlled 1500m long crossing loop at Tabilk;
- remotely controlled signalling between Seymour and Shepparton, including changes at Murchison East, Toolamba and Mooroopna;
- · secure overnight stabling and servicing facility at Shepparton for VLocity; and
- expanded crew facilities at Shepparton.

As set out in section 7.1 of the report (Attachment 1), total cost of these upgrades, inclusive of 30% contingency is \$101m.

#### Rolling Stock

Although some of the current locomotive-hauled carriages are now up to 60 years old, it is expected that these will need to be replaced, although there are no firm plans for their withdrawal at present. The 2002-5 Regional Fast Rail (RFR) project added 76 VLocity Diesel Multiple Unit (DMU) railcars to the fleet, and this has been progressively expanded to 192 railcars with a further 33 on order to mid-2018. However these additional cars have already been committed on other routes.

There is no realistic ability for V/Line to provide additional rolling stock for the Shepparton service from the existing fleet, either locomotive-hauled or DMUs. The government will need to purchase additional fleet capacity in order to directly or indirectly provide additional services using VLocity DMUs on the Shepparton line.

Minutes - Ordinary Council Meeting - 18 April 2017

- 175 -

#### 10.11 Passenger Rail - Services Project and Economic Impact Study Reports (continued)

The cost of new VLocity rolling stock of 4x3 cars is predicted as \$84.5m.

#### Capital Costs

Total capital investment required is therefore in the region of \$186m.

#### **Operational Costs**

Under Scenario 2A, the annual incremental operating costs (OPEX), net of prospective additional revenue, is approximately \$5.7m above existing costs. The incremental annual cost is lower if Scenario 1 – 5 daily services – has been implemented.

<u>Shepparton Passenger Rail Improvements Economic Impacts Study</u> SGS Australia (SGS) were engaged to identify and quantify the financial and nonfinancial economic benefits of the passenger rail service plan identified in the Shepparton Passenger Rail Services Report for eight daily services.

The Project case is based on Scenario 2A above as described in the Shepparton Passenger Rail Services Project Report. Under this scenario, Shepparton will be served by eight return rail services to Melbourne on weekdays and two on weekends with a journey time of around 2:20 hours.

Improvements in the frequency, speed and reliability of rail services to Shepparton will result in higher patronage. A key question for estimating the benefits of improved rail is the quantum of this increase in patronage.

The current service provides capacity for approximately 550,000 trips (both directions). Estimated passenger numbers of 155,000 per annum equates to an average occupancy of 30%. Under the Project case capacity will increase to 1.7 million trips per annum (both directions).

It is assumed that improvements in the frequency, speed and reliability of rail services to Shepparton will result in higher patronage based on:

- evidence from the introduction of the Regional Fast Rail (RFR) in Bendigo and Ballarat resulted in higher patronage; and
- latent demand for passenger rail where this is competitive with car travel.

The introduction of the Regional Fast Rail (RFR) coincided with significant increases in passenger numbers. In the case of the Bendigo service, passenger numbers more than doubled in four years, with around 1.5 million passengers using the services in 2005/6 increasing to over three million in 2009/10. Passenger numbers on the Ballarat service increased by a similar magnitude. All services that benefited from the RFR service improvements saw a significant increase in passenger numbers of at least 1 million passenger over the four year period shown.

Minutes - Ordinary Council Meeting - 18 April 2017

- 176 -



#### 10.11 Passenger Rail - Services Project and Economic Impact Study Reports (continued)

The study presents the Benefit-Cost Ratio for three levels of passenger increase from the current situation (Base Case) of 155,000 passengers per annum:

Increase relative to Base Case	Benefit Cost Ratio
100%	0.58
150%	0.85
200%	1.12

This shows that an increase in passenger numbers of 150% by 2025, which would be a reasonable expectation based on other strategic rail projects, would provide a financial benefit-cost ratio of 0.85.

#### **Council Plan/Key Strategic Activity**

The work is in accordance with the Greater Shepparton Council Plan 2013-17 and helps delivery key infrastructure and economic improvements identified. These are:

#### 4. Quality Infrastructure

We will provide and maintain urban and rural infrastructure to support the development and liveability of our communities.

4.2 - We will promote economic growth through working with existing businesses and industries, encouraging new business development and diversification, attracting and supporting education within our city, and strengthening the agricultural industry.

#### Strategies

- Advocate for the delivery of improved passenger rail services to the Greater Shepparton including "fast rail" services.
- Lobby and advocate to other levels of government for funding for major infrastructure projects.

#### 3. Economic Prosperity

We will promote economic growth through working with existing businesses and industries, encouraging new business development and diversification, attracting and supporting education within our city, and strengthening the agricultural industry. 3.1 - Maximise opportunities to ensure Greater Shepparton leads Victoria, retaining and attracting education and industry.

#### Strategies

• Develop and implement a strategy promoting Shepparton as the regional capital.

#### Risk Management

No adverse risks have been identified in relation to endorsing the recommendations in this report.

#### Policy Considerations

This work supports existing Council policy including the *Greater Shepparton Council Plan* 2013-2017 and the *Greater Shepparton* 2030 Strategy, 2006.

Minutes - Ordinary Council Meeting - 18 April 2017

- 177 -



### 10.11 Passenger Rail - Services Project and Economic Impact Study Reports (continued)

#### **Financial Implications**

There are no financial implications identified in relation to endorsing the recommendations in this report. The cost of both reports have been funded by the Council.

#### Legal/Statutory Implications

No legal or statutory implications have been identified in relation to endorsing the recommendations in this report.

#### Environmental/Sustainability Impacts

There may be indirect environmental or sustainability benefits in reduction of carbon dioxide and emissions resulting from a consequential reduction in car journeys. These are explored in the economic benefits study

#### **Social Implications**

Increases and improvement to passenger services is likely to benefit those suffering from transport disadvantage, particularly people without access to a car and to young people and those who are elderly and less-abled. Improved access to services in Shepparton, including education and health services, will have social benefits, as will improved access to strategic services and events in metropolitan Melbourne.

#### Economic Impacts

Economic benefits are assessed in the Shepparton Passenger Rail Economic Impact Study Report.

The current service provides capacity for approximately 550,000 trips (both directions). Estimated passenger numbers of 155,000 per annum equates to an average occupancy of 30%. It is assumed that improvements in the frequency, speed and reliability of rail services to Shepparton will result in higher patronage based on:

- evidence from the introduction of the Regional Fast Rail (RFR) in Bendigo and Ballarat resulted in higher patronage; and
- latent demand for passenger rail where this is competitive with car travel.

Under the Project case capacity will increase to 1.7 million trips per annum (both directions).

The introduction of the Regional Fast Rail (RFR) coincided with significant increases in passenger numbers. In the case of the Bendigo service, passenger numbers more than doubled in four years, with around 1.5 million passengers using the services in 2005/6 increasing to over three million in 2009/10. Passenger numbers on the Ballarat service increased by a similar magnitude. All services that benefited from the RFR service improvements saw a significant increase in passenger numbers of at least 1 million passenger over the four year period shown.

Minutes - Ordinary Council Meeting - 18 April 2017

- 178 -



#### 10.11 Passenger Rail - Services Project and Economic Impact Study Reports (continued)

The study presents the Benefit-Cost Ratio for three levels of passenger increase from the current situation (Base Case) of 155,000 passengers per annum:

Increase relative to Base Case	Benefit Cost Ratio
100%	0.58
150%	0.85
200%	1.12

This shows that an increase in passenger numbers of 150% by 2025 would provide a financial benefit-cost ratio of 0.85.

#### Consultation

As part of the economic benefits study, SGS ran a stakeholder engagement session for organisations and bodies in Shepparton on 13 February 2017. This was attended by:

- Committee for Greater Shepparton
- GV Health
- Dawes & Vary Riordan Lawyers Pty Ltd
- La Trobe University
- GoTAFE
- Shepparton Transit
- Office of Suzanna Sheed
- Shepparton RAILS

This session provided the opportunity for local and strategic partners to help scope the economic benefits and ensure that local and regional benefits were adequately captured.

SGS also met with Government Departments, including staff from the Department for Economic Development, Jobs, Transport and Resources.

Council officers believe that appropriate consultation has occurred and the matter is now ready for Council consideration.

#### Strategic Links

a) Greater Shepparton 2030 Strategy, 2006

Improvement to Passenger Rail is identified in the Greater Shepparton 2030 Strategy, 2006 Report 6: Infrastructure:

- The development of a fast train to Melbourne.

b) Other strategic links

Development of passenger rail services to Shepparton is supported by Infrastructure Victoria and Department for Economic Development, Jobs, Transport and Resources as part of strategic economic development of regional Victoria.

Minutes - Ordinary Council Meeting - 18 April 2017

- 179 -



#### 10.11 Passenger Rail - Services Project and Economic Impact Study Reports (continued)

#### Conclusion

This report to Council seeks to provide feedback on the results of two studies designed to underpin Council's ongoing work advocating for improved passenger rail services between Greater Shepparton and Melbourne.

As Shepparton continues to grow, and its importance as a regional centre is strengthened, the need for increased rail passenger capacity will grow. The Passenger Rail Services Project Report demonstrates that realistic passenger rail improvement scenarios are possible within the context of wider regional and strategic rail developments. These scenarios have dependencies on a wide range of developments and Council will need to join forces with others to lobby for network wide improvements that also secure sustainable benefits for Shepparton. The cost of achieving realistic eight daily return services to Melbourne is \$185 million by 2025.

The economic benefits study demonstrates that there are significant financial and nonfinancial benefits to both Shepparton and the wider Hume region. The Cost Benefit Analysis shows that an increase in passenger numbers of 150% by 2025 would provide a financial benefit-cost ratio of 0.85.

#### Attachments

Nil

Minutes - Ordinary Council Meeting - 18 April 2017

- 180 -