

Lot boundaries Parkland Railway precinct Railway line Overhead powerlines Existing kerb Proposed kerb Existing paved footpath Proposed concrete footpath Proposed paved footpath Proposed car parking Existing fence Proposed fence Proposed SSRIP Crossing Proposed deviation (by others) Area of future development

Tree Legend

Tree precinct Existing deciduous tree Existing evergreen tree Existing Eucalyptus tree **Proposed Plane tree** Proposed Eucalyptus tree Proposed deciduous tree

Pedestrian & Cyclist Connections Legend

Existing cycle lane Existing shared path Existing recreational path Future cycle lane (GSCC Cycling Strategy 2013-2017) Future segregated cycle lane (GSCC Cycling Strategy 2013-2017)

Shepparton Railway Precinct Master Plan 2017

- Railway station with future upgrade Future mixed use development Future pedestrian overpass with lifts Future public realm space Future green space Future link Future car parking

Project: 1820_Shepparton Railway Linkages Sheet: LP01_Overall Concept Plan Client: Greater Shennarton City Council

	Greater Snepparton City Council							
	Scale:	1:2,000 at A1	Designed by:	CR & GC	June 2018			
	Revision:		Drawn by:	GC	June 2018			
•	© Liesl Mal	an Landscape Architects		ABN 39 133 179 212				
3	This Document is copyright protected and may only be used for he purpose for which it was							
ГC	commissioned. Unauthorised use prohibited. All dimensions and levels to be checked on the project							

© Liesl Malan Landscape Architects A This Document is copyright protected and may only be used for he purpose for commissioned. Unauthorised use prohibited. All dimensions and levels to be che before commencing any works or shop drawings. Drawings not to be scaled.

Wyndham & Hayes Street intersection Traffic Signal upgrade by others. Preliminary layout only

Retain existing kerb and parking areas

Relocate Telstra pillar and distribution box to allow for the shared path

Consider

fences with

path safety

discussing raking

property owners

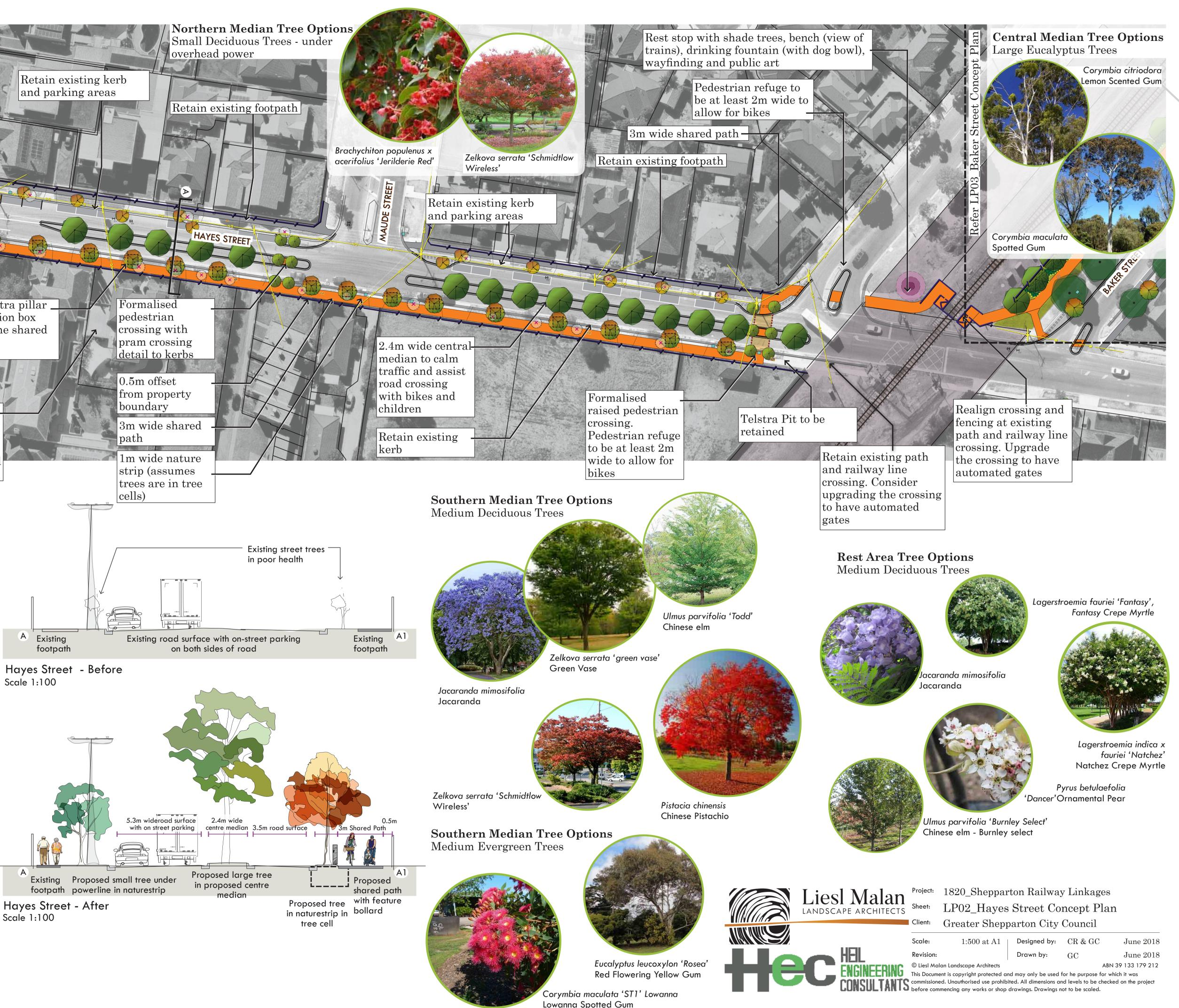
to improve shared

Formalised pedestrian crossing with

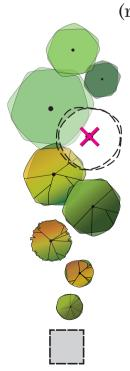
boundary

1m wide nature strip (assumes

Scale 1:100



Scale 1:100



(refer Plant Species Options list) Existing deciduous tree Existing evergreen tree Existing Eucalyptus tree Existing tree to be removed Proposed Plane tree Proposed large Eucalyptus tree Proposed medium deciduous tree Proposed small deciduous tree Proposed tree at pedestrian crossing Proposed tree cell

Legend

GOULBURN

Lot boundaries Parkland Railway precinct Railway line Overhead powerlines Existing kerb Existing kerb to be removed Proposed kerb Existing paved footpath Proposed concrete footpath Proposed paved footpath Proposed car park Existing fence Proposed fence Proposed raised pedestrian crossing Proposed shelter

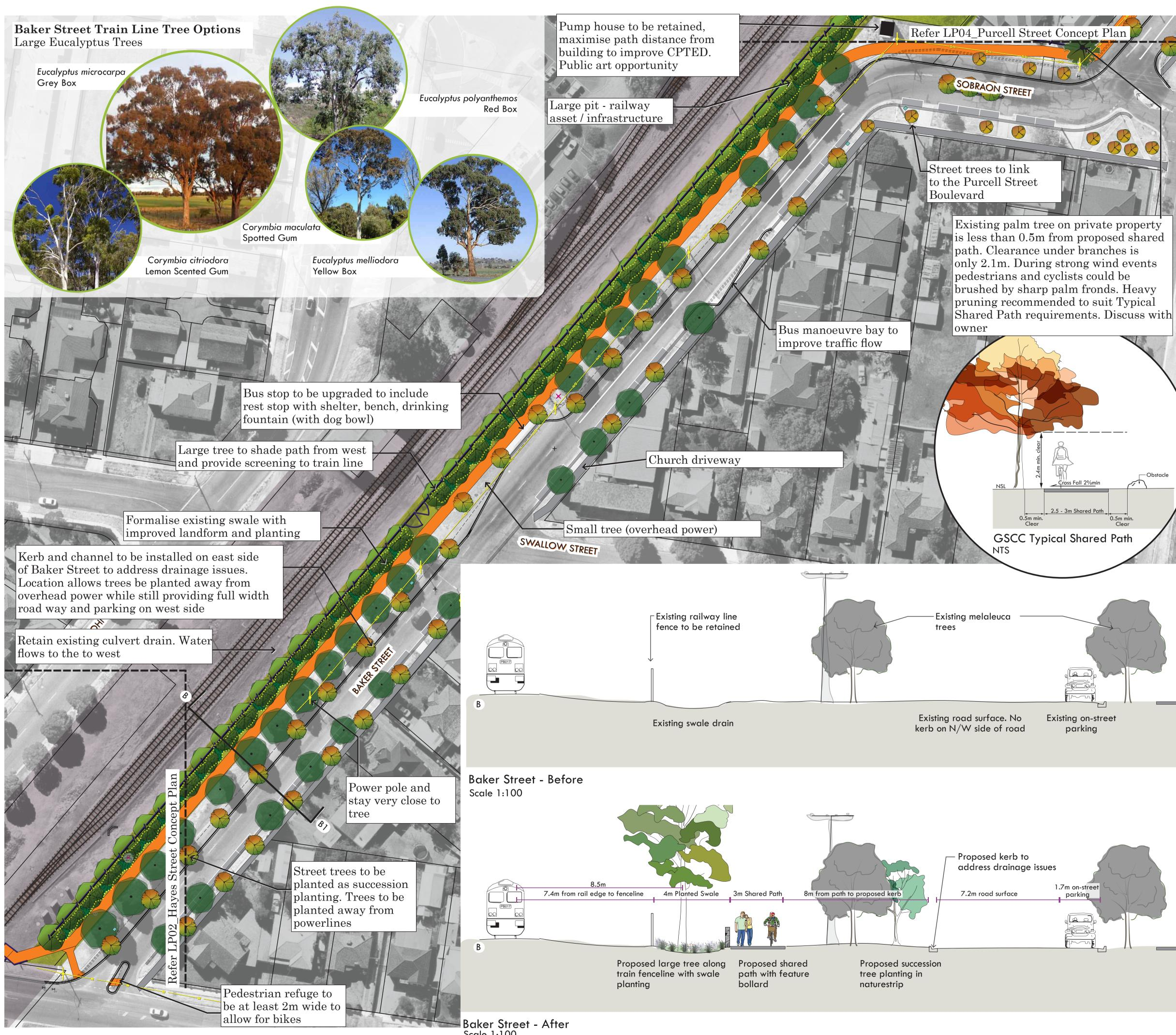
UNYWD

Proposed street furniture

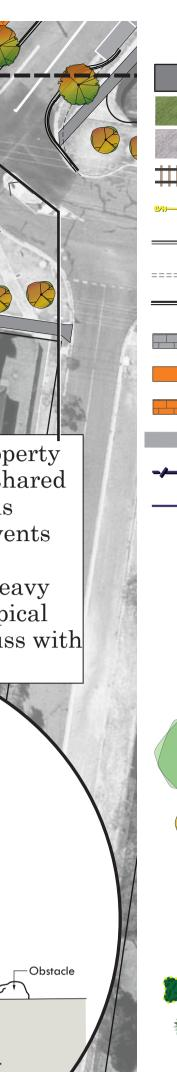
Tree & Plant Legend

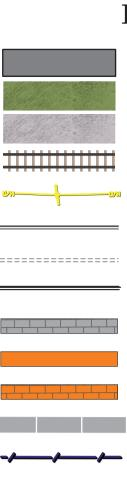
Proposed rest stop

	Scale:	1:500 at A1	Designed by:	CR & GC	June 2018	
	Revision:		Drawn by:	\mathbf{GC}	June 2018	
G	© Liesl Malan Landscape Architects			A	BN 39 133 179 212	
	This Document is copyright protected and may only be used for he purpose for which it was					



Scale 1:100



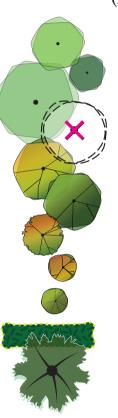






Lot boundaries Parkland Railway precinct Railway line Overhead powerlines Existing kerb Existing kerb to be removed Proposed kerb Existing paved footpath Proposed concrete footpath Proposed paved footpath Proposed car park Existing fence Proposed fence Proposed shelter Proposed street furniture

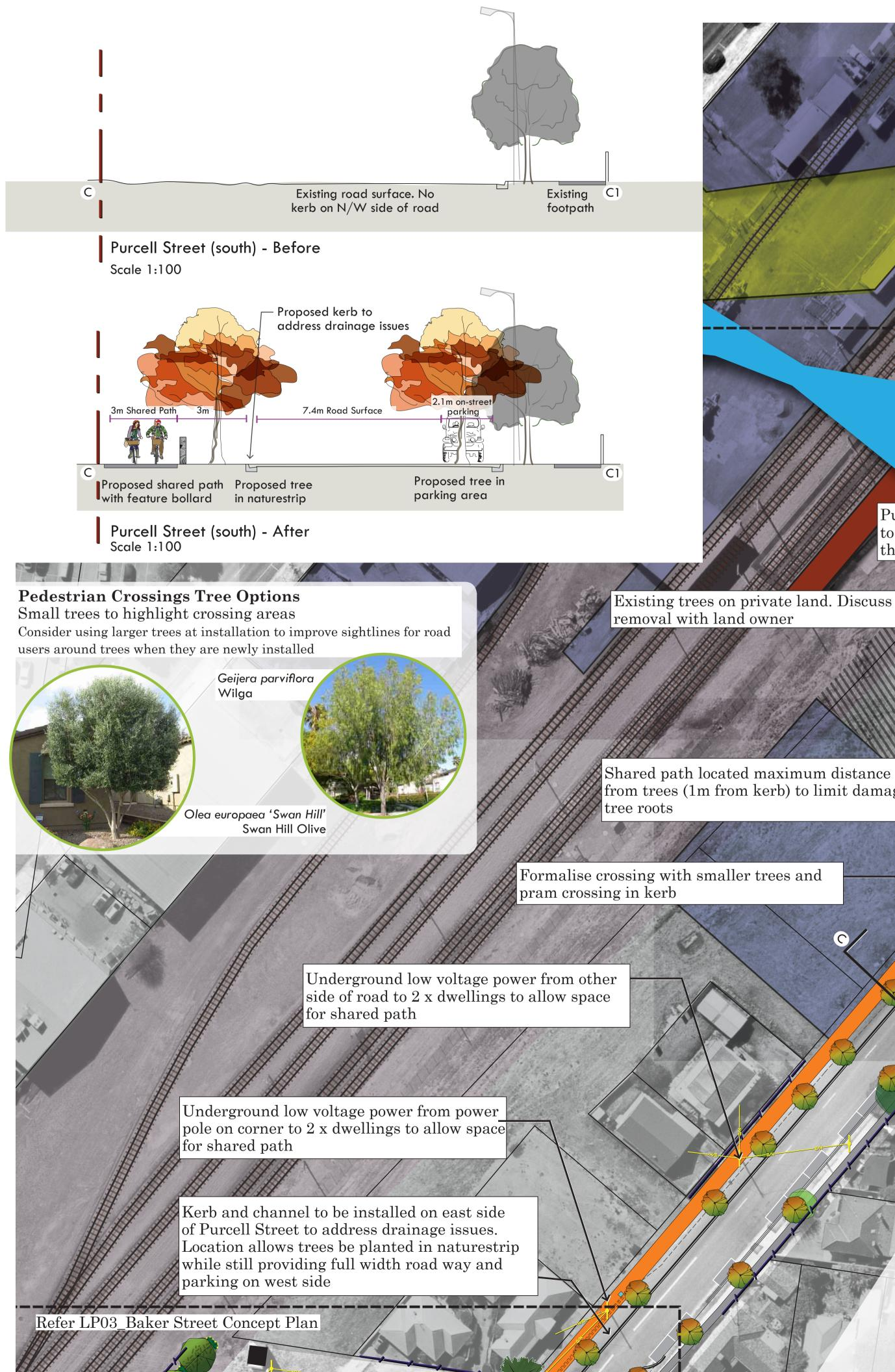
Tree & Plant Legend (refer Plant Species Options list)



Existing deciduous tree Existing evergreen tree Existing Eucalyptus tree Existing tree to be removed Proposed Plane tree Proposed large Eucalyptus tree Proposed medium deciduous tree Proposed small deciduous tree Proposed tree at pedestrian crossing Proposed swale planting Existing palm tree on private property (refer note)



This Document is copyright protected and may only be used for he purpose for which it was commissioned. Unauthorised use prohibited. All dimensions and levels to be checked on the project before commencing any works or shop drawings. Drawings not to be scaled.



Discuss removal/ significant pruning of shrubs growing from private land over path (creating a CPTED concern) with owner

Shepparton Railway Station

Bus manoeuvre bay to improve traffic flow

RCEIL

Refer LP05_North Street Concept Plan

Formalise crossing with smaller trees and pram crossing in kerb. Wombat crossing may interfere with bus traffic movements

Future Pedestrian **Overpass**

Purcell Street Boulevard trees to be planted on both sides of the road

Existing trees on private land. Discuss

Future Carpark for Railway Station

from trees (1m from kerb) to limit damage to

Purcell Street & Baker Street Tree Options Deciduous, Urban Trees small leaf, long life & small fruit/seed Lagerstroemia fauriei 'Fantasy',

Fantasy Crepe Myrtle

ASHENDEN

Lagerstroemia indica x fauriei 'Natchez'

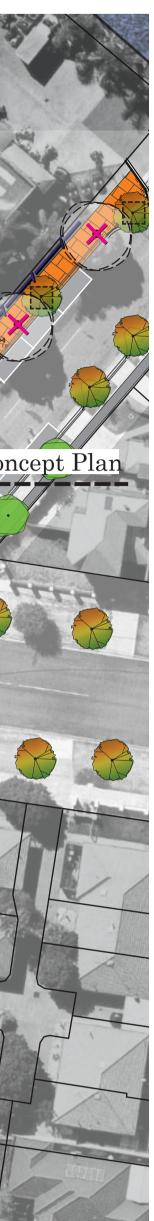
Pyrus calleryana 'Winter Glow' **Ornamental Pear**

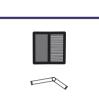
> Ulmus parvifolia 'Todd' Chinese elm

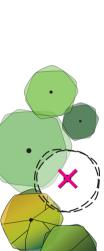
Zelkova serrata 'green vase' Green Vase

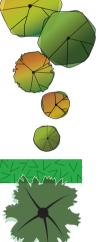
Pyrus betulaefolia Dancer'Ornamental Pear

Zelkova serrata 'Schmidtlow Wireless'













Legend

Lot boundaries Parkland Railway precinct Railway line Overhead powerlines Existing kerb Existing kerb to be removed Proposed kerb Existing paved footpath Proposed concrete footpath Proposed paved footpath Proposed car park Existing fence Proposed fence Proposed shelter Proposed street furniture

Tree & Plant Legend (refer Plant Species Options list)

Existing deciduous tree Existing evergreen tree Existing Eucalyptus tree Existing tree to be removed Proposed Plane tree Proposed large Eucalyptus tree Proposed medium deciduous tree Proposed small deciduous tree Proposed tree at pedestrian crossing Proposed garden bed Existing palm tree on private property (refer note) Proposed tree cell

Shepparton Railway Precinct Master Plan 2017

Railway station - with future upgrade Future mixed use development Future pedestrian overpass with lifts Future public realm space Future green space Future car park

Natchez Crepe Myrtle





This Document is copyright protected and may only be used for he purpose for which it was commissioned. Unauthorised use prohibited. All dimensions and levels to be checked on the project before commencing any works or shop drawings. Drawings not to be scaled.